

Committee: T&E

Committee Review: Completed
Staff: Glenn Orlin, Senior Analyst
Purpose: Final action – vote expected

Keywords: #Rustic Roads, Master Plan, M-NCPPC

AGENDA ITEM #2B July 25, 2023 Action

SUBJECT

Worksession/Action - Rustic Roads Functional Master Plan Update

EXPECTED ATTENDEES

Tanya Stern, Acting Director, Planning staff
Robert Kronenberg, Deputy Director, Planning staff
Patrick Butler, Chief, Upcounty Planning Division, Planning staff
Donnell Zeigler, Master Planner Supervisor, Upcounty Planning Division, Planning staff
Roberto Duke, Co-Project Manager, Upcounty Planning Division, Planning staff
Jamey Pratt, Co-Project Manager, Upcounty Planning Division, Planning staff
Tim Cupples, Chief, Transportation Engineering Division, Transportation Department (DOT)
Richard Dorsey, Chief, Highway Services Division, DOT

COMMITTEE RECOMMENDATIONS

At its July 17 worksession, the Transportation and Environment Committee unanimously recommended approval of the master plan with the following changes:

- Reclassify Frederick Road (MD 355) between MD 109 and the Frederick County line from Rustic to Country Connector.
- Reclassify Bentley Road from MD 108 to the Sandy Spring Museum entrance as a Country Road, not a Rustic Road.
- Reclassify the northernmost 300' of Meeting House Road as a Country Road, not an Exceptional Rustic Road.
- Classify Holsey Road as a Country Road, not a Rustic Road.
- Reclassify Elton Farm Road from an Exceptional Rustic Road to a Rustic Road.
- Revise Recommendation #2 on page 53 to note that rustic roads will receive a level of maintenance to allow for safe travel for all users of the roads, and for operators of agricultural equipment in particular.
- Note that the road and lane widths described in the Plan are approximations.

The Committee recommended that, over the next year, DOT comprehensively review the Rustic Roads Program Method 2 Executive regulation—in consultation with Planning staff, the Rustic Roads Advisory Committee, the Agricultural Advisory Committee, and other stakeholders—and bring a revised regulation back to the Council in 2024.

The Committee also recommended:

 Starting with the FY25-30 CIP, split the current <u>Resurfacing: Residential/Rural Roads</u> project into two new separate projects: Resurfacing: Residential Roads and Resurfacing: Rural Roads.

- Starting with the FY25-30 CIP, split the current <u>Residential and Rural Road Rehabilitation</u> project into two new separate projects: <u>Residential Road Rehabilitation</u> and <u>Rural Road Rehabilitation</u>.
- Starting with the FY25 Operating Budget, separate out rural roadway maintenance and rural right-of-way maintenance as separate programs in the program budget.

The background information is in the attached staff report, which also includes a draft adoption resolution reflecting the Committee's recommendations and other technical revisions, starting on ©53.

Alternative format requests for people with disabilities. If you need assistance accessing this report you may <u>submit alternative format requests</u> to the ADA Compliance Manager. The ADA Compliance Manager can also be reached at 240-777-6197 (TTY 240-777-6196) or at adacompliance@montgomerycountymd.gov

MEMORANDUM

July 20, 2023

TO: County Council

FROM: Glenn Orlin, Senior Analyst

SUBJECT: Rustic Roads Functional Master Plan¹

PURPOSE: Worksession/Action

T&E Committee recommendation (3-0): Adopt the draft resolution on ©53-XX reflecting the Committee's proposed revisions to the Final Draft Plan, as well as some technical changes.

* * *

Staff anticipated to attend the session include:

Tanya Stern, Acting Director, Planning staff
Robert Kronenberg, Deputy Director, Planning staff
Patrick Butler, Chief, Upcounty Planning Division, Planning staff
Donnell Zeigler, Master Planner Supervisor, Upcounty Planning Division, Planning staff
Roberto Duke, Co-Project Manager, Upcounty Planning Division, Planning staff
Jamey Pratt, Co-Project Manager, Upcounty Planning Division, Planning staff
Tim Cupples, Chief, Transportation Engineering Division, Transportation Department (DOT)
Richard Dorsey, Chief, Highway Services Division, DOT

Earlier this year the Planning Board transmitted its Final Draft update to the Rustic Roads Functional Master Plan. Although the Plan has been amended several times as part of individual area master plans, this is the first comprehensive update since 1996. The direct effect of this Final Draft is to reclassify several roads to be Rustic or Exceptional Rustic Roads and, in a few cases, declassifying them, which has implications regarding their maintenance and potential reconstruction as governed by the County Code (Section 49, Article 8; see pp. 98-100 of the Final Draft) and an associated Executive regulation (COMCOR 49.79.01; see pp. 101-108). The Plan also includes 39 other recommendations related to the composition and purposes of the Rustic Roads Advisory Committee, the Executive regulation and Department of Transportation policies regarding maintenance, rustic road program awareness, historic preservation, traffic calming, the Dedicated But Unmaintained (DBU) Policy, Bikeway Master Plan, Vision Zero, and historic preservation.

¹ Key words: #Rustic Roads, master plan

The Final Draft is comprised of two volumes. Volume I consists of background information, road classifications, other related recommendations, and appendices containing related documents. Volume II consists of the detailed roadway profiles for each road in the program, including the significant features that warrant their designation as Rustic or Exceptional Rustic. *Councilmembers are urged to bring their copies of both Volumes I and II to this worksession.*

The composition and purposes of the Rustic Roads Advisory Committee are described in the County Code, so any revisions can be actuated only by a bill. Council staff requested the Planning Board prepare such legislation, which was introduced as Bill 30-23 and is addressed in the next agenda item during this worksession. **T&E Committee recommendation (3-0): Delete the "Rustic Roads Advisory Committee Changes" section of the Final Draft on pp. 58-59, including Recommendations #28 and #29, and renumbering the subsequent recommendations on pp. 60-63 accordingly.** It is possible that the Council will adopt a revised version of the Board's recommendation rendering these recommendations moot. Even if it doesn't, it is also possible that a future Council subsequently will revise this Council's decisions on composition and purposes before the Plan is amended again.

The Council held its public hearing on the Final Draft on April 18, 2023. This memorandum addresses issues raised in the hearing testimony and related correspondence, by the Department of Transportation (DOT), and by Council staff.

- A. Reclassifications. The criteria for classifying a road as Rustic or Exceptional Rustic are defined in Sections 49-78 of the Code:
 - (a) *Classification*. The County Council may classify, reclassify, or revoke the classification of an existing public road or road segment as a rustic road or an exceptional rustic road by approving an amendment to the functional plan and the relevant area master plan.
 - (b) *Criteria for rustic road*. Before classifying a road as rustic, the Council must find that an existing public road or road segment:
 - (1) is located in an area where natural, agricultural, or historic features are predominant, and where master planned land use goals and zoning are compatible with a rural/rustic character;
 - (2) is a narrow road intended for predominantly local use;
 - (3) is a low volume road with traffic volumes that do not detract significantly from the rustic character of the road;
 - (4) (A) has outstanding natural features along its borders, such as native vegetation, stands of trees, stream valleys;
 - (B) provides outstanding vistas of farm fields and rural landscape or buildings; or
 - (C) provides access to historic resources, follows historic alignments, or highlights historic landscapes; and
 - (5) the history of vehicle and pedestrian crashes on the road in its current configuration does not suggest unsafe conditions.

The Council must not classify a road as rustic if that classification will significantly impair the function or safety of the road network.

- (c) Criteria for exceptional rustic road. The Council may classify an existing public road or road segment as an exceptional rustic road. Before classifying a road as an exceptional rustic road, the Council must find that the road or road segment:
 - (1) qualifies as a rustic road under subsection (b);

- (2) contributes significantly to the natural, agricultural, or historic characteristics of the County;
- (3) has unusual features found on few other roads in the County; and
- (4) would be more negatively affected by improvements or modifications to the physical characteristics of the road than would most other roads in the rustic roads program.
- (d) Significant features. When the Council classifies a road as a rustic road or an exceptional rustic road, the Council must identify the significant features of each such road that must be preserved when the road is maintained or improved.

Currently there are 99 roads in the Rustic Roads Program: 13 are classified as Exceptional Rustic, 80 are Rustic, and 6 have portions that are both Rustic and Exceptional Rustic. The Final Draft recommends adding 17 more roads to the program: 16 Rustic and one Exceptional Rustic. Of the roads currently classified as Rustic, the Final Draft recommends reclassifying all or part of 17 of them to Exceptional Rustic. Two roads are recommended to be declassified as Rustic.

Furthermore, the Final Draft proposes revising the termini of the Rustic or Exceptional Rustic classification on 17 roads. More complete descriptions are provided for 27 roads, and revisions to significant features are identified for 31 roads.

This section addresses comments which disagree with the Rustic and Exceptional Rustic Road classifications, termini, and/or significant features incorporated in the Final Draft.

1. <u>Batchellors Forest Road</u>. This is a Rustic Road for its entire length between Georgia Avenue and Dr. Bird Road in the Olney area. The Board recommends reclassifying the westernmost 1,200 feet as a Neighborhood Collector² as there is considerable non-local traffic between Georgia Avenue and Harvest Intercontinental Church and an entrance to Olney Manor Recreational Park. The roadway profile is in Vol. II, pp. 18-20.

DOT believes that more segments of the road should be considered for reclassification, given that there is suburban development along it in places (©3). Councilmember Luedtke supports the Final Draft's recommendation to reclassify the westernmost 1,200', but she also agrees with DOT that other segments of road should be considered for reclassification (©54).

While there are a few small residential subdivisions that have Batchellors Forest Road as their access to the outside world, none of them are on the road itself. There are a few scattered houses along the road's frontage, but that is not atypical of a rustic road. The traffic on the road is not particularly high: a traffic count taken prior to the pandemic in the northern portion of the road by Farquhar MS shows about 1,200 vehicles per day (vpd), well below the 3,000 vpd guidance in the 1996 comprehensive plan update. **T&E Committee recommendation (3-0): Concur with the Final Draft.**

2. <u>Frederick Road</u>. The segment of MD 355 between MD 109 and the Frederick County line through Hyattstown has been classified as a Rustic Road since the program began in 1994. The roadway profile is in Vol. II, pp. 111-113. DOT believes that it should not be so classified, pointing out that this segment has a high traffic volume—nearly 16,000 vpd—and a significant crash history. Furthermore, its roadscape is largely controlled by its being part of the Hyattstown Historic District (©3).

² In the former classification system, this would be a Primary Residential Street,

- T&E Committee recommendation (3-0): Concur with DOT; this segment should be reclassified from a Rustic Road to a Country Connector, which is the classification of MD 355 south of MD 109. In any event, given that this is a State highway over which the County has no jurisdiction, the Rustic classification has no effect on maintenance or reconstruction.
- 3. <u>Meeting House Road and Bentley Road</u>. These two roads, running south and north from Olney-Sandy Spring Road (MD 108) n Sandy Spring, have been classified for many years as Exceptional Rustic and Rustic, respectively. The roadway profiles are in Vol. II, pp. 33-35 and pp. 206-208.

DOT notes that on both roads the first 500' away from MD 108 have zoning that is not compatible with a Rustic or Exceptional Rustic classification, and that they provide access to businesses (on Meeting House Road) and the Sandy Spring Museum (on Bentley Road). (See ©3.) T&E Committee recommendations (3-0): Reclassify Bentley Road from a Rustic Road to a Country Road between MD 108 and the Sandy Spring Museum entrance, and reclassify the first 300' of Meeting House Road from an Exceptional Rustic Road to a Country Road south of MD 108 for approximately 300'.

4. <u>Holsey Road</u>. North of Damascus, this road runs east from Ridge Road (MD 27) for about two-thirds of a mile before transitioning to a private driveway. It is currently a Country Road. The Final Draft recommends it be classified as a Rustic Road. The roadway profile is in Vol. II, pp. 154-157.

Warren Fleming of the Damascus Connection Committee raised several issues about the classification, in particular traffic and fire response concerns due to its narrow width, which varies between 14-17' (©4). He notes that there is community support for sidewalks, streetlights and other improvements that would not occur if it were classified as Rustic. The Rustic Roads Advisory Committee (RRAC) recommends not classifying the road as Rustic in support of Mr. Fleming (©6-7). Councilmember Luedtke concurs (©54).

Mr. Fleming's safety concerns are not atypical; many Rustic and Exceptional Rustic Roads are basically one lane, requiring oncoming vehicles to yield to each other and having the effect of lowering speed. However, the first 0.2-mile of the road east of MD 27 has some commercial entities and most of the homes that front on the entire road, which sit in close proximity to each other. The significant features that make this road eligible for Rustic designation—the hedgerows, the McAbee House, and three scenic vistas—all lie east of that point.

Council staff recommends retaining the Country Road classification in the first 0.2-mile away from MD 27 and classifying Holsey Road as a Rustic Road beyond that point. T&E Committee recommendation (3-0): Classify Holsey Road as a Country Road, not a Rustic Road.

5. <u>Awkard Lane</u>. This is a Neighborhood Street in the Cloverly area, a dead-end street off of Holly Grove Road. Although it was nominated for consideration, the Board does not recommend classifying it as Rustic because the roadscape lacks sufficient rustic character (p. 26). The Rustic Roads Advisory Committee (RRAC) believes it should be so classified because of its significance to the

historic black community of Holly Grove, and the RRAC notes that the designation is supported by the Holly Grove Historical Preservation Association as well. The RRAC believes it to be like Nicholson Farm Road in Dickerson, which is recommended for Rustic designation (©8).

T&E Committee recommendation (3-0): Concur with the Planning Board not to classify Awkard Lane as Rustic. While it clearly meets most of the other required criteria for Rustic designation, it doesn't meet the following criterion:

is located in an area where natural, agricultural, or historic features are predominant, and where master planned land use goals and zoning are compatible with a rural/rustic character; ... [emphasis mine]

6. <u>Elton Farm Road</u>. Councilmember Balcombe raised concerns about how often the gravel on the unpaved portion of Elton Farm Road needs to be regraded after major storms. She proposed that the road be reclassified from Exceptional Rustic to Rustic, which would allow the unpaved portion to be tar-and-chipped. T&E Committee recommendation (3-0): Reclassify Elton Farm Road from Exceptional Rustic to Rustic, and amend its Significant Features to be consistent with a Rustic classification.

For more background about the Planning staff's reasoning in recommending certain roads for the program and not others, see its response to questions posed by Councilmember Friedson (©14-20).

7. <u>Bridges</u>. Of the Plan's list of 40 bridges that have significant features to be preserved (pp. 116-117), DOT remarks that 24 of them are either modern bridges with little historic significance or standard bridges with little structural significance (©2). The implication is that the restrictions on their rehabilitation and reconstruction should be lessened. Most of the bridges in question are on Exceptional Rustic Roads.

The existing Executive regulation has this guidance for the rehabilitation or replacement of bridges on Exceptional Rustic Roads:

Bridge replacement or rehabilitation must be of a design and material which preserves or enhances the rustic appearance of the road. Bridges must be replaced at a scale and with materials similar to those of the previously existing structure. If a different design is required for environmental or safety reasons, new bridges must be of a design and material that complements or enhances the rustic appearance of the road. On exceptional rustic roads, a new or rehabilitated deck should be no wider than the existing deck unless improvements are specifically needed for the transportation of agriculture related equipment, in which case the new or rehabilitated deck should be no wider than the existing approaches. [emphasis mine]

Thus, the regulation already would allow a one-lane bridge on an otherwise two-lane road to be widened to two lanes should the County deem it were specifically necessary to convey agricultural equipment. The guidance for Rustic Roads is even less restrictive.

An incentive for widening such bridges is to allow a bridge replacement to be eligible for Federal bridge aid. To be eligible the bridge must be at least 20 feet long; the width varies according to the daily traffic volume, but in no case would a single-lane bridge be eligible unless it were to receive a specific waiver from the Federal Highway Administration. In the past, however, the Council has

periodically passed up the potential for Federal aid in order to replace a structurally insufficient onelane bridge with a new one-lane bridge. An example was a bridge on White Ground Road south of Boyds, which the Council opted to fund entirely with County resources.

T&E Committee recommendation (3-0): Concur with the Final Draft Plan's identification of these bridges as significant features.

- 8. <u>Road and lane widths</u>. DOT recommends that references to road and lane widths should be noted as "tentative" as some existing roads may not account for the width of pavement buried beneath foliage or the roadway edge deteriorated for any reason. Pavement markings may be revised for safety reasons, potentially changing the width of lanes (©2). T&E Committee recommendation (3-0): Concur with DOT, except to note that road and lane widths are often "approximate" rather than "tentative."
- **B.** Maintenance. Other than the composition of the RRAC, the largest issue raised at the public hearing was the maintenance of Rustic and Exceptional Roads. DOT received credit for responding to dire situations that require immediate attention, but the general thrust of the testimony was that there is not sufficient routine maintenance, whether it be cleaning out culverts and drainage swales, trimming the tree canopy to provide clearance for large agricultural equipment, roadway patching and resurfacing, replacing pipe and guardrail, etc.

Councilmember Balcombe's staff posed three questions to DOT regarding maintenance of these roads. Here are the questions and the replies from DOT:

How are priorities decided?

All pavement management projects, which include Rustic Roads, are handled the same for creating list for potential projects. The priority list is primarily determined by the PCI (Pavement Condition Index), our main metric for measuring the quality of the roadway.

Are Rustic Roads treated any differently? Resurfacing? Tree trimming?

Rustic Roads are treated differently in the context of preserving the significant features of Rural Rustic Roads. DOT's primary goal is to maintain safe passage on all roadways.

Tree trimming is a critical issue for the rustic roads. Is there a height standard for trimming the rustic roads?

Normally, our standard is to trim 14' above the pavement. However, to avoid conflict with farm equipment, we trim 18' above the pavement for Rural Rustic Roads.

DOT has prepared a presentation showing the rural road maintenance work it has accomplished over the past seven years (©21-45). DOT staff will be on hand to answer questions from Councilmembers.

The Final Draft contains 17 recommendations regarding maintenance and improvements (pp. 52-56). Some of them recommend revisions to the Executive regulation, and others relate to DOT procedures and practices. While Council staff concurs with these recommendations, on their own they have no force. T&E Committee recommendation (3-0): Over the next year, DOT should comprehensively review the Rustic Roads Program Executive regulation, in consultation with

Planning staff, the RRAC, the Agricultural Advisory Committee, and other stakeholders, and to bring a revised regulation back to the Council in 2024. This regulation has not undergone a comprehensive review since it was promulgated in 1996—27 years ago—so it is overdue to be updated.

Councilmember Balcombe raised a concern about the Recommendation #2 on page 53, specifically the part that notes that rustic roads should be maintained so they are safe for all users. Her concern is that the safe movement of agricultural equipment is not specifically mentioned. T&E Committee recommendation (3-0): Revise Recommendation #2 as follows:

A rustic or exceptional rustic road will receive the level of maintenance as necessary to ensure its continued viability as a transportation facility and to allow for safe travel by all users of the road, and by agricultural equipment in particular. Maintenance will be provided at the same level as other roads in the county while still preserving the rustic qualities of the road. MCDOT and other plan stakeholders should explore and consider a dedicated funding source to ensure a high commitment to the maintenance of rustic and exceptional rustic roads.

A more significant contributor to the maintenance problem is the simple lack of sufficient resources devoted to it. It is a problem that is shared by all rural roads, not just those designated as Rustic or Exceptional Rustic. As DOT would be the first to admit, it doesn't receive close to the amount of funding it needs to be as proactive as both the farmers and residents who use these roads would like. The 2020 Infrastructure Maintenance Task Force Report (IMTF) documents for several types of County infrastructure the shortfall between the funds budgeted and the amount that optimally should be budgeted. For example, the budget for residential and rural resurfacing in the FY24 Operating Budget (preventative maintenance to retard pavement failures) is less than two-thirds the amount needed (\$2.6 million compared to \$4.0 million), and the budget for such resurfacing in the FY24 Capital Improvements Program (CIP) is less than 25% the amount needed (\$11 million versus \$49 million).

Generally, in the competition for scarce resources, infrastructure maintenance often does not fare well. The next IMTF report, due to be published early next year, is likely to show an even larger disparity between what is budgeted versus what is needed. The first task, however, should be to publicly track how much funding is used to maintain rural roads: currently it is lumped with residential roads in budget requests. **T&E Committee recommendations (3-0):**

- Starting with the FY25-30 CIP, split the current <u>Resurfacing: Residential/Rural Roads</u> project (the project description form in the Amended FY23-28 CIP is on ©46-47) into two new separate projects: <u>Resurfacing: Residential Roads</u> and <u>Resurfacing: Rural Roads</u>.
- Starting with the FY25-30 CIP, split the current <u>Residential and Rural Road Rehabilitation</u> project (the project description form in the Amended FY23-28 CIP is on ©48-49) into two new separate projects: <u>Residential Road Rehabilitation</u> and <u>Rural Road Rehabilitation</u>.
- Starting with the FY25 Operating Budget, separate out rural roadway maintenance and rural right-of-way maintenance as separate programs in the program budget. The current program budget is on ©50.

Attachments

Comments from DOT	©1-3
Comments from the Damascus Connection	©4-5
Comments from the RRAC regarding Holsey Road	©6-7
General comments from the RRAC	©8-13
Planning staff reply to Councilmember Friedson's questions	©14-20
DOT presentation regarding maintenance on Rustic and	
Exceptional Rustic Roads	©21-45
Current Resurfacing: Residential/Rural Roads PDF	©46-47
Current Residential and Rural Road Rehabilitation PDF	©48-49
Current DOT General Fund program budget	©50
Memo from Councilmember Luedtke	©51-52
Adoption resolution based on T&E recommendations	©53-68

F:\ORLIN\FY23\t&e\rustic roads mp\230717te.docx



Christopher R. Conklin Director

DEPARTMENT OF TRANSPORTATION

MEMORANDUM

April 28, 2023

TO: Evan Glass, President

Marc Elrich

County Executive

Montgomery County Council

FROM: Timothy H. Cupples, PE, Deputy Director for Transportation Policy

Department of Transportation (MCDOT)

SUBJECT: Rustic Roads Functional Master Plan Update

Planning Board Draft – MCDOT Comments

We have reviewed the February 2023 Public Hearing Draft of the Rustic Roads Functional Master Plan Update ("the Plan"). MCDOT strongly supports the vision of the Plan and welcomes the opportunity to maintain these roads in a context-sensitive manner while supporting our agricultural and tourism industries.

This Plan provides excellent history, narrative, and descriptions of the evaluated roads, including thoughtful traffic and collision data analysis. We are grateful for the responsiveness of staff throughout this process and believe the success of this partnership can be seen in the quality of the Plan.

The comments below summarize MCDOT's most significant remaining concerns regarding the Plan:

1) Rustic Roads Advisory Committee (RRAC): We support adding two at-large members, bringing the total membership of the RRAC to nine. We also support removing the requirement that the members who are owner-operators of commercial farmland must "earn 50 percent or more of their income from farming".

2) <u>Bridges:</u> We agree that bridge replacements should preserve the existing aesthetic to the extent feasible. When modern safety standards preclude maintaining a particular aesthetic, other options must be considered. This could include reconstructing a modern bridge with features that reflect the Rustic nature, realigning the road and constructing a new bridge that complies with current standards while preserving the existing bridge in-place for pedestrian and bicycle use, or perhaps thoroughly document the existing/previous bridge to preserve its history before replacing it.

Some of bridges identified as significant are either modern bridges with little historical significance, or standard bridges with little structural significance. We suggest that the Plan identify what other objectives should be achieved when these less significant bridges are rehabilitated or reconstructed. These structures include:

Berryville Road	M-0028, M-0029
Burnt Hill Road	M-0157
Edwards Ferry Road	M-0181
Glen Road	M-0013, M-0014, M-0015
Gregg Road	M-0119
Haviland Mill Road	M-0098
Howard Chapel Road	M-0123
Martinsburg Road	M-0042
Mouth of Monocacy Road	M-0043
Query Mill Road	M-0020, M-0329
River Road	M-0038, M-0039, M-0040
Sugarland Road	M-0034, M-0035
Swains Lock Road	M-0022
Sycamore Landing Road	M-0031, M-0032
White Ground Road	M-0048
Wildcat Road	M-0068
	Burnt Hill Road Edwards Ferry Road Glen Road Gregg Road Haviland Mill Road Howard Chapel Road Martinsburg Road Mouth of Monocacy Road Query Mill Road River Road Sugarland Road Swains Lock Road Sycamore Landing Road White Ground Road

3) Road Widths: References to road and lane widths should be noted as tentative, as lane widths along many of these roads can and do change over time. Widths along some existing streets may not account for the width of pavement presently buried beneath foliage and eroded hillside or where the edge of the pavement has deteriorated over time. Similarly, pavement markings may change for safety reasons, potentially changing the width of lanes.

- 4) <u>Batchellors Forest Road:</u> Batchellors Forest Road has experienced significant suburban growth, serves as a regional connector, and provides access to numerous schools and cultural and recreational destinations. Portions of this roadway do not appear to meet the Local Use and Traffic Volumes parameters of a Rustic Road. While the majority of the road retains its rustic road characteristics and we agree that these portions should continue to be designated as such, we recommend that the Planning Department reconsider the physical extents of the Rustic designation for this road.
- 5) <u>Frederick Road:</u> Frederick Road (MD 355), a State road providing regional connectivity, has the highest traffic volume in the program and a substantive history of crashes. It does not appear to meet the criteria of a Rustic Road and risks diluting the program's integrity. Furthermore, the road's significant features are buildings and views, which are protected by the existing Hyattstown Historic District.
- 6) Meeting House Road & Bentley Road: Meeting House Road and Bentley Road, both in the Sandy Spring area, partially run alongside CRN zoning. Bentley Road also provides access to the Sandy Spring Museum, and Meeting House Road has a large age-restricted multi-family proposed development. Reiterating comments made during the 2015 Sandy Spring Rural Village Plan: we note that the first 500 feet from MD 108 (Olney Sandy Spring Road) along each road do not appear to meet the criteria for Rustic Roads and inclusion of these segments should be reconsidered.

Should you have any questions regarding our comments on the Plan, please feel free to contact me or Mr. Andrew Bossi, Senior Engineer, at andrew.bossi@montgomerycountymd.gov.

THC:AB

cc: Dale Tibbitts, MCCEX Chris Conklin, MCDOT Emil Wolanin, MCDOT Richard Dorsey, MCDOT Andrew Bossi, MCDOT Kara Olsen-Salazar, MCDGS

Warren Fleming Testimony



TO
Park and Planning Commission
04-18-2023

Park and Planning Commission

My name is **Warren Fleming** and I'm a Prior Commissioner for Montgomery County Historic Preservation Commission. I'm also a relative of the Holsey Family that once thrived on Holsey Road. The historic significance of Holsey Road is a cow path that was once used to access the Mullinax Plantation. After the **Emancipation Proclamation** was executed, the slaves from the **Mullinax Plantation** were placed on **Holsey Road**. **The name Holsey came from John Holsey who was the slave and overseer**.

Please be advised that my testimony today isn't about the historic significance of Holsey Road, but to inform the Councilmembers of the safety and preservation risks to be considered if this road is classified as Rustic. Please be advised that many of the residents and the Holsey Family aren't in favor of the **Rustic Road Reclassification as well**.

Safely

The classification of Rustic Rual Roads limits the upgrades that this road needs. The road is highly utilized with Amazon Trucks, special delivery Trucks, UPS Trucks, visitors, and maintenance crew accessing the horse farm located at the end of Holsey Road, business office at the entry of 27 and Holsey Road, The Holsey Family gathering at Harvey Zeigler estate along with the members of the Damascus Connections Committee meeting in which I'm the President just to name a few. There are about thirty new families that has moved on Holsey Road and many of these families has kids.

The main problem I foresee with all the traffic is in the case of a fire. The fire truck will not have enough room to enter and return if other motorists are in the area at the same time. Since there are no Fire Hydrants, the trucks will have a hard time leaving and returning since the road is so narrow. Another risk is the steep curves on a one lane road that don't allow a motorist to see around the corner. We have a huge problem with snow removal when the county plows the snow and leaves the plowed snow along the streets, this causes runoff during the melting process. There is no proper water runoff nor streetlights. Please be advised that Holsey Road currently doesn't have a quote unquote street classification.

Preservation

As a prior Commissioner for Montgomery County Historic Preservation Commission is to understand the urgency of identifying and preserving Montgomery County historic treasures. In all cases, once a site has been identified as Historic, renovations and upgrades are conducted to bring these sites up to code. In the case of Holsey Road, we cannot afford to downplay or whitewash the historic significance this site brings to Montgomery County and the State of Maryland. I'm currently working with the State of Maryland to put a Historic Marker on 27 that will identify the historic significance of Holsey Road.

I'm working with Park and Planning on installing a Historic Marker between Harvey Zeigler home and his sister home on Holsey Road. The embarrassment my committee has suffered due to previous county council members putting a stop to my committee's Historic Marker Installation Project because we used the terms Nego and Colored to describe African American history. I'm currently working with Park and Planning and the Office of Human Rights to restore this project and also working with the Holsey Family, and the Damascus Heritage Society in writing a book about Holsey Road and the Mullinnix Plantation.

The Damascus Heritage Society Museum hosts the historical significance of Damacus each month and for the month of November 2022, we are highlighting Holsey Road. I hope each of you will come out and see and hear the history of Holsey Road. As some of you know that I have been a soldier for Civil Rights and Humanitarian services for many years in Montgomery County and around the State of Maryland. Some of my accomplishments are as follow:

- Spearheaded the initial efforts with my uncle Harvey Zeigler to install a community organization called "The Damascus Heritage Society" in which we installed and operated a successful museum for the artifacts of Damascus Maryland. This organization was formed to allow the Black and White residents of Damascus Maryland to come together for a common goal and work together in unity.
- Support Park and Planning and the Council in lobbying for the initial funding for the implementation, preservation and renovation of the Rily Plantation and the construction of the Josiah Henson Museum.
- Worked with Park and Planning and the County Council in identifying over 100 historic African American Sites in Montgomery County.

Warren Fleming

President The Damascus Connection Committee and Prior Commissioner for Park and Planning Historic Preservation Commission



RUSTIC ROADS ADVISORY COMMITTEE



July 5, 2023

Montgomery County Council Council Office Building 100 Maryland Avenue Rockville, Maryland 20850

RE: Rustic Roads Functional Master Plan Update Recommended Designation for Holsey Road

Dear Council President Glass and Councilmembers:

At our most recent meeting held on June 8, 2023, the Committee voted to withdraw our support for designation of Holsey Road as rustic or exceptional rustic.

We are sensitive to and appreciative of the testimony of local resident Warren Fleming, who provided comments to both the Planning Board and the Council at public hearings. Mr. Fleming is a relative of the Holsey family and was presenting on behalf of himself and residents who live on Holsey Road. Holsey Road was proposed for addition to the program not only because of its striking views of farm fields and gentle curves, but because of its location within a historic African American community. The concerns that we addressed by this vote are that if the road were designated rustic, it could preclude such improvements as sidewalks and street lights. This was part of an overall concern expressed by Mr. Fleming about the ability of residents to further develop their properties along the road. Mr. Fleming is correct that those particular improvements are not usually appropriate on rustic roads. Other concerns he expressed regarding safety and fire and rescue access are not affected by a rustic designation.

Planning Department staff has stated that "The land through which it passes is zoned RC (Rural Cluster), which only allows one house per five acres, and AR (Ag Reserve), which only allows one house per 25 acres. The development plan is anticipated to remain rural. Substantial development is not possible along this road. The concerns laid out are common to all rustic roads and have not presented obstacles to additional houses being built or prevented first responders from reaching houses along the road."

It is well known that African Americans, both through the operation of law (such as red-lining) and the practice of private discrimination (such as discriminatory neighborhood covenants), have been denied the growth in personal wealth that many Americans achieve through home ownership. Even if some of the upgrades that residents seek may never be brought to this road due to zoning, the Rustic Roads Advisory Committee does not wish to stand in the way of any or all such potential improvements given this history.

Thank you for considering our views. You may reach the Committee through our staff coordinator, Christina Contreras, at christina.contreras@montgomerycountymd.gov

Laura Van Etten, Chair

faunth Ece

Committee Members:

N. Anne Davies, Barbara Hoover, Charles Mess, Kamran Sadeghi, Dan Seamans, Elena Shuvalov, Jamey Pratt







RUSTIC ROADS ADVISORY COMMITTEE



TESTIMONY OF RUSTIC ROADS ADVISORY COMMITTEE PUBLIC HEARING ON RUSTIC ROADS FUNCTIONAL MASTER PLAN APRIL 18, 2023

INTRODUCTION

This amazing program gives every one of us the opportunity to come upon livestock grazing quietly next to a road; to cruise through the shade of mature trees overhead; to burst out into a grand view of open land with forests and farm fields: these are the joys of traveling on a rustic road in Montgomery County. This program is the envy of many states and counties across the country. Thanks to the Council of 1993, a process was set in place to protect rural roads from over-engineering, widening, and straightening. It has resulted in the preservation of historic alignments and views, allowing one to experience some of the County's rural beginnings, while providing an attractive means for enjoying agritourism and Heritage Tourism.

ROAD DESIGNATIONS

The Committee voted in advance on many but not all road designations and the Planning Department supported most of those positions. We express our support for the rustic and exceptional rustic designations in this Draft Plan. In particular, we support the road designations as proposed in the Draft Plan as exceptional rustic, as several roads have unique features that are worthy of this designation.

ROAD DESIGNATION REQUEST: AWKARD LANE

Awkard Lane was nominated for rustic designation and strongly supported at the Planning Board by the Holly Grove Historical Preservation Association. The Committee did not vote on this matter. Planning staff did not wish to include this road as rustic since it did not have views of farm fields or rural landscapes or buildings; this is a misapplication of the criteria in the Code by staff. In fact, the road seems to meet the legal criteria for rustic designation based upon its historic alignment. Since 1880 it has been an important road in Holly Grove, an historic black community. It could be fairly compared to another nominated road which has been approved for inclusion in the Draft Plan, Nicholson Farm Road, which is being included in the program based upon its historic alignment, and also does not have views of farm fields or rural landscapes or buildings. (The word "Farm" in the name was added to distinguish this road from another road named Nicholson Road elsewhere in the County – there is no farm related to a Nicholson family here as the Nicholsons were house builders in the town of Dickerson. Perhaps the road would be better named West Nicholson Road.)

ROAD PROFILES

The Committee members drove most of the roads in the program to provide new and updated Road Profiles, and we support these as included in the proposed Draft Plan.

SIGNIFICANT FEATURES

The Committee worked closely with the Planning Department on identifying features to be protected such as narrow and historic bridges, and views of landmarks, outstanding trees, and open fields. We support the inclusion of the Significant Features as proposed in the Draft Plan.

RECOMMENDATIONS

STAKEHOLDER MEETINGS

The Committee is being asked to host meetings between MCDOT and certain farmers put forth by the Office of Agriculture in order to address maintenance complaints on the roads. We concur with this process so that we may comply with the Open Meetings Act. Tree trimming, potholes, standing water – these complaints are heard about every type of road in the County and are not particular to rustic roads. The Committee is not responsible for road maintenance and as we pointed out several times during the worksessions on this plan, rustic roads are entitled to the same level of maintenance as all other roads in the County. The Executive Regulations already make this clear, although this Draft Plan proposes additional clarifications to the two existing paragraphs. To the extent MCDOT may have limited funding and personnel and therefore falls behind in routine maintenance, the maintenance on many County roads becomes complaint-driven. The Committee has worked closely with MCDOT to provide input on maintenance needs as we learn of these issues.

MAINTENANCE AND IMPROVEMENTS

ROADSIDE VEGETATION

Regarding tree-trimming, the Planning staff proposed to the Planning Board using 18 feet as the height at which trees should be trimmed on roads used for movement of large agricultural equipment. This 18-foot standard had been in guidelines as supported by MCDOT and RRAC for two years. Planning staff had originally proposed 17 feet prior to reviewing the guidelines. The point behind using 18 feet is to facilitate fewer trips to each road, since tree branch growth will increase in succeeding years, and the benefit of the higher level is that it could be up to three years before MCDOT must re-trim on one of these roads (saving time and funds). After the Planning Board voted to accept the 18-foot height, instead of removing the reference to 17 feet, Planning staff decided on their own to put 17 feet in as a minimum height for tree branches. This defeats the purpose of the 18-foot goal, which is to bring the trimming needs of the commodities farmers in line with the abilities of MCDOT. If 17 feet is the minimum, MCDOT will be on every road every year, which is not feasible, and this recommendation will be ignored. 14 feet is the height of the equipment intended to be protected by this language.

ROAD WIDTHS

The Committee currently meets with MCDOT regarding road widths prior to patching and paving and supports this suggestion in the Draft Plan that we continue this practice.

ROAD SURFACES

DUST SUPPRESSANT ON GRAVEL ROADS

Gravel roads now receive adequate and proper dust suppressant, thanks to MCDOT's support for research by the Committee to identify products used by surrounding jurisdictions that had success with dust suppressant practices.

ASBESTOS MITIGATION ON SHORT SECTION OF ONE GRAVEL ROAD

River Road, one of the program's most prominent and beautiful gravel roads, had a complete renovation in 2021. The road was tested for asbestos and .01% of asbestos was found in a 780-foot section of the five mile rustic portion of that road. This section will be encapsulated beginning on April 24, 2023 to prevent any exposure to asbestos from that road segment.

POLITICIANS ROADS

Two "Politicians Roads" remain in the County – those with concrete center strips – Sugarland Road and Martinsburg Road. Both are designated exceptional rustic. Both should have stonedust shoulders, but currently have an asphalt product applied over the road shoulder inappropriately. Martinsburg Road is also designated Historic. The improper paving over the shoulders of these exceptional roads should be removed.

BRIDGES

The Committee supports the proposed language on bridges calling for an engineer with historic preservation experience to be engaged on historic bridges, as well as to encourage MCDOT and SHA to seek design exceptions for certain bridges. The design exceptions enable receipt of federal funding for one-lane bridges and there is every reason for the County to be encouraging that practice.

DRAINAGE

Culverts under many roads in the County have become clogged and it has come to the attention of the Committee that there is no routine inspection of culverts. Thus, a culvert backup can be the cause of water backed up on a road, and even cause the loss of an entire section of road (and these events occur all over the County, not related to rustic designation). If a culvert is not working properly, an entire roadside can become washed out and stripped of the native vegetation that serves to absorb water and send water naturally onto the surrounding landscape off the road. Thus we agree with the Draft Plan's recommendation that culverts be inspected and cleared and we strongly oppose the use of roadside ditches which are contrary to best practices and unsuitable along rustic roads.

TRAFFIC CALMING

TRAFFIC CONTROL MEASURES AND VISION ZERO

The Committee fully supports traffic calming on rustic roads and notes that under Vision Zero, many streets in the County are being downsized in order to slow traffic. Intersections are also being shrunk for the same reason. The narrow width of most of the rustic roads is an inherent traffic calming device, and the narrow bridges serve as a further means to bring speeding under control. In addition, for the first time, pursuant to the Committee's request to Council during consideration of the recent Complete Streets bill, speed humps may be used on designated rustic roads (our usual advance consultation with MCDOT regarding these and other proposed traffic control proposals will occur). The Committee is well aware that the low gray box-style speed cameras with the technology to issue tickets is the best way and the least distracting way to address speeding effectively. However, the availability and placement of these cameras is solely within the discretion of the Police Department and there does not seem to be the widespread use of them that is likely warranted.

SCENIC VIEWS

The Committee works within the Development Review process to protect scenic views on rustic roads, and also reviews driveway placement for the Department of Permitting Services. We support the language in the Draft Plan to protect views and vistas.

DBU ROADS

Dedicated But Unmaintained (DBU) roads were reviewed by the Planning Board at the request of MCDOT. There is a hypothetical issue being raised that residents on DBU roads might want to upgrade

their roads pursuant to modern County engineering standards which would then entitle them to County maintenance. In fact, none of the residents of the four rustic roads that MCDOT has put on their DBU list has ever requested such an upgrade. This is partly because the cost of a DBU road being "brought up to a standard" of a modern engineered road would be incurred fully by the residents. We support keeping these roads in the program, and while we agree that DBU roads should not be proposed for inclusion in the program in the future, we do not believe that MCDOT should apply the DBU standard retroactively to any more roads in the program.

BYCYLISTS

Bicyclists enjoy riding on the rustic roads. Several leaders and many members of cycling clubs provided testimony in favor of this program. The point of enjoying these roads and their challenging hills and extraordinary views is to be riding where there are no bike paths. While not mentioned in this Draft Plan, it should be noted that bike paths are not acceptable along rustic roads. Sidewalks are also not acceptable along rustic roads except for possible extreme circumstances, and the Committee always stands ready to review and advise on such proposals.

SCENIC BYWAYS

We support the Draft Plan's goal for the County to coordinate efforts on Scenic Byways. A C&O Canal Byway plan would showcase the rustic roads that are a part of Heritage Tourism canal access.

MEMBERSHIP

The Committee voted to increase membership by two at-large members and to remove the requirement that farmer members earn 50% or more of their income from farming (note that there are no financial disclosure requirements filed with an application). The elimination of the income test was to permit greater diversity in filling farmer-member positions on the Committee, since those who can meet the current test are farmers with large land holdings and the attendant wealth found among established White families. The Planning Board worked through many suggestions for membership changes offered by Planning staff. Their decision was to recommend one additional farmer member and one additional at-large member, and to remove the citizens association affiliations for two of the existing membership criteria, essentially resulting in 3 at-large members. The Planning Board decided to retain the income requirement for farmer members. We can support these changes as proposed, or as we offered in the Planning Board worksession, support no changes to the membership requirements.

However, Planning staff added additional language on their own without the approval of the Planning Board. There was no acceptance by the Planning Board for listing types of members who could fill atlarge positions. This kind of chatty language has no place in a statute, and is specifically objectionable based upon what Planning Board Commissioners said when voting. First, a Commissioner stated that seeking religious members was not appropriate as it could be perceived as inappropriately combining church and state. Second, another Commissioner rejected references to winery and brewery owners because they have considerable wealth, and therefore would not contribute to any diversity goals in membership recruitment. In addition, winery and brewery owners would qualify as farmer members because their status as "agritourism" requires them to grow crops used in their products. In fact, the Committee has previously had a winery family member serving as a farmer member. Finally, interested parties could be found who grow some table crops in their home gardens — confusing that with membership on the Committee as a farmer is inappropriate. All of these extra suggestions should be dropped.

The Ag Advisory Committee has recommended that three farmer members of the Committee must own or lease combines, drill planters, tank sprayers, or sod harvesters. There are 558 farms in the County, but only 34 farmers would meet the combine/planter part of this test. (Source: most recently available data from 2017 Ag Census.) A few other farmers who do not farm corn and soy may own or lease large sprayers. There are only 3 sod farmers in the County. This is a non-representative subset of our County's farmers and such limitations are not appropriate in this program.

The Ag Advisory Committee also recommends changing 3 at-large members to only 2, and putting a table crop farmer or someone engaged in agritourism on the Committee. Table crop farmers and those owning agritourism sites would, as noted above, qualify for membership as farmers, and should not take the place of the other rustic roads users who are so important to the purpose of the program.

The rustic roads are beneficial to the County for attracting new businesses and employers whose employees will have nearby access to natural features, historical experiences, and recreational activities such as biking, hiking, fishing, kayaking and the like. Residents of the down county areas have long appreciated the rustic roads. These roadway users should be sought for Committee membership, instead of doubling down on a minority of users. Support for the program is essential for membership because public outreach is a key facet of the program.

HISTORIC PRESERVATION

We support the goals listed in the section entitled Historic Preservation which calls on Historic Preservation staff to increase awareness, provide documentation, and formalize the historic resources on rustic roads. We want the Council to be aware that the items under this topic are not intended to be activities conducted by the Committee but by Planning staff. The Committee already performs public outreach at several venues. We fully support the recommendations to enhance the knowledge of Black history, women's history, Native American history; to showcase and preserve related locations such as burial sites; and to provide interpretive signage and materials reflecting these histories at sites along rustic roads. Historically Black rural communities are often found on these roads and should be much more fully represented in the information available relating to these locations.

PERIODIC PLAN UPDATES

The Draft plans suggests that instead of waiting over 25 years for a comprehensive update, the plan should be amended more frequently. The Committee supports this in part.

In cases where a nomination has been waiting five years or more, a limited master plan amendment should be initiated to address the nominated road. However, the Committee does not support this process becoming a periodic review of all things in the program as the language contained here suggests. That was never the intent of this concept which was proposed by the Committee.

Limited review of specific roads requested for inclusion in the program would ensure that communities would not have to wait 25 years to see their road designated. That should be the sole feature of this suggestion. Under no circumstances should the Planning Board or County Council be put in the position to be taking up "mini master plans." And the Committee does not wish to be put in that position either.

Significant Features should not be subject to periodic reviews; in this Draft Plan not one of them was removed. Commemorating a Significant Feature with a marker is not appropriate as a policy matter, but only as a stand-alone request.

CONCLUSION

We are available to answer questions and provide further information to the Council.

Committee Members:

Laura Van Etten, Chair N. Anne Davies, Barbara Hoover, Charles Mess, Kamran Sadeghi, Dan Seamans, Elena Shuvalov







RUSTIC ROADS ADVISORY COMMITTEE



TESTIMONY OF LAURA VAN ETTEN CHAIR, RUSTIC ROADS ADVISORY COMMITTEE PUBLIC HEARING ON RUSTIC ROADS FUNCTIONAL MASTER PLAN APRIL 18, 2023

Council President Glass and Members of the County Council, I am here today to speak on behalf of the Committee to express our support for this Draft Master Plan. We believe it is a strong plan that will ensure the ongoing success of the program.

Rustic roads benefit Montgomery County. They play a major role in Heritage Tourism, which brings in over \$376 million in revenue annually and supports over 5,300 jobs, according to Sarah Rogers, the Executive Director of Heritage Montgomery. These roads give the experience of being carried back in time, and they set the stage for numerous historic, cultural and natural sites along the roads.

You will hear complaints about maintenance on these roads -- these types of complaints are the same for every road in the County and are not particular to rustic roads. The need for proper maintenance is established in law, and called out clearly and frequently in the Draft Master Plan. We support the recommendations in this Draft Plan to have the Department of Transportation address maintenance concerns routinely and directly, and want the Council to understand that there should be adequate budgetary provision for the tree maintenance that is needed on all roads in the Ag Reserve, not just rustic roads. Maintenance shortcomings by DOT should not affect the makeup of the Committee membership.

While many rustic roads are found in the Ag Reserve, some of which are state Roads and others which are fully contained in Parks, a full third of them are outside the Ag Reserve and can be enjoyed in many towns and rural areas that I'm sure you are familiar with. If any Councilmembers would like to have a tour of some of the rustic roads, please reach out to me or to our Planning Board member and we will look for a way for the Historic Preservation planning staff to host a tour in compliance with the Open Meetings Act. We would love for you to experience these amazing Heritage Tourism assets.

Committee Members:
Laura Van Etten, Chair
N. Anne Davies, Barbara Hoover, Charles Mess,
Kamran Sadeghi, Dan Seamans, Elena Shuvalov





At our meeting on May 22, 2023, Councilmember Friedson asked us to look into a couple of questions to help better understand some of the recommendations in the Rustic Roads Functional Master Plan Update:

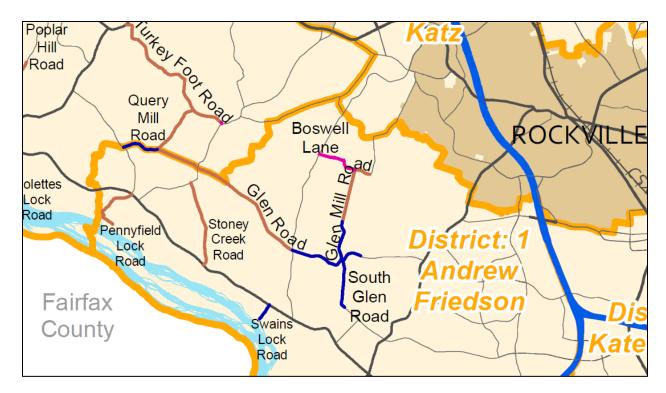
- 1) What is different about the roads that have been nominated as rustic with this Update as opposed to the past? If they are rustic roads, why are they only just now being recognized as such?
- 2) What has changed with the two roads being recommended for removal from the Rustic Roads Program?

The table on the following pages describes the known history of any past evaluations of the roads considered for a rustic designation in this plan. Five additional roads had been nominated as rustic but were removed from consideration early in the process and were not further evaluated; these roads are not included in the table. Three of these are private roads, and therefore ineligible for the Program. For a fourth road, planners determined that it is too early to know if the remaining segments of MD97 outside of Brookeville will meet the criteria for a rustic road until the Brookeville Bypass project has been completed and new traffic patterns have developed. For the fifth road, it was apparent early on that the nominated segment of Barnesville Road would not meet the criteria of primarily only serving local traffic.

Looking at the roads in the table, it seems that the roads we are recommending as new rustic roads generally fall into one of the following categories:

- No history of prior evaluation efforts found.
- Previously evaluated; no explanation given for not designating.
- Was previously evaluated, but new information has been found or land use recommendations have changed that now make the road eligible for designation.

The map below shows the rustic roads in Council District 1. The brown lines are regular rustic roads, while the blue lines are the exceptional rustic roads. The one pink road shown here, Boswell Lane, is one of the two roads recommended to be removed from the Rustic Roads Program. This road was designated rustic with the 2002 Potomac Subregion Master Plan, but in the past twenty years many new homes have been built along this road and it has lost most of the rustic character it may have once had, looking more like a regular suburban neighborhood street than a rustic road. There are brief glimpses of rustic character in a few short sections of the road, but there are numerous roads in the county that contain even more such pockets of natural features or an occasional fence that it would be hard to make the case for as rustic roads.



The other road being removed from the Program, Link Road near the Patuxent River, was completely rebuilt after the rustic designation and retains even less of a rustic character, with regularly spaced landscaping trees, ditches along the road, a perfectly consistent road width and surface, and modern, landscaped houses. The part of that road that is truly rustic was found to be a private driveway leading to a single old farmhouse; with this section of the road being ineligible for the Program, it makes little sense to retain the road as rustic. Planners did not receive any testimony regarding the recommendation to remove these two roads from the Rustic Roads Program.

Below is a list of roads that were nominated for a rustic designation for this master plan. Roads which were eliminated from consideration early in the master plan process are not included, but a few which received further consideration are. We have attempted to explain any prior evaluation for a rustic designation and have provided a reason for formerly evaluated roads that were not classified as rustic but which we now believe qualify as rustic (or, in one case, exceptional rustic). For those that have not been evaluated before, we have speculated on why it might be the case, but do not have further documentation for them.

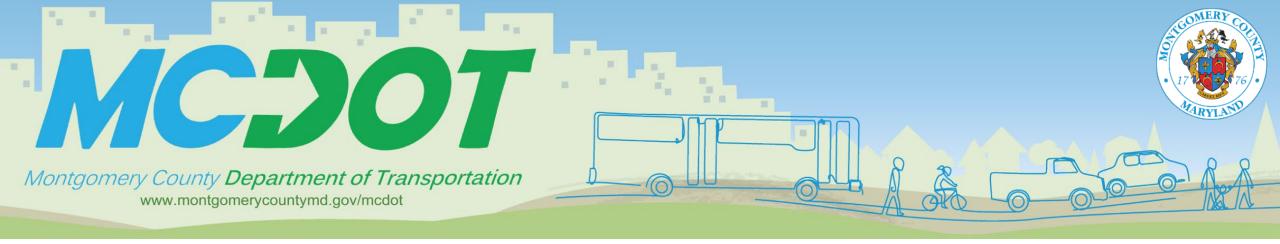
Road Name	Area	Extents	Recommendation	History of Nomination
Aitcheson Lane	Burtonsville	Riding Stable Road to end of county maintenance	Rustic	Within the area covered by the 1997 Fairland Master Plan. It is unknown why this road was never evaluated for a rustic designation in the past. It is a borderline case, but it meets the criteria for a rustic designation.
Awkard Lane	Cloverly	Holly Grove Road to end of county maintenance	Do not designate rustic	Was evaluated for a rustic designation in the 2005 Olney Master Plan but planners at the time determined it didn't meet the necessary criteria. We agree that it lacks sufficient rustic character, despite the history of the area as a historic African American community. See Holly Grove Road below for a road similarly evaluated but for which we recommend a rustic designation.
Brighton Dam Road (Extension to existing rustic road)	Brookeville	Bordly Drive to New Hampshire Avenue (MD 650)	Do not designate rustic	Was considered as part of 2005 Olney Master Plan but was determined to not meet the criteria of only serving local traffic. It was suggested when renominated that the non-local traffic wasn't as high as was feared in 2005, but it still holds true and MCDOT has additional safety concerns due to flooding.

Road Name	Area	Extents	Recommendation	History of Nomination
Brown Church Road	Damascus	Ridge Road (MD27) to end of county maintenance	Rustic	Within the area covered by the 2006 Damascus Master Plan. It is unknown why this road was never evaluated for a rustic designation in the past. It is quite rustic.
Bucklodge Road (MD117)	Boyds	Darnestown Road (MD 28) to Barnesville Road (MD 117)	Rustic	Was considered for a rustic designation in the original 1996 RRFMP, but was not designated because of the crash rate. More recent crash rates do not indicate an unsafe road. Another borderline case, but it meets the criteria for a rustic designation.
Dickerson Church Road	Dickerson	Dickerson Road (MD 28) to Dickerson Road [loop]	Rustic	Dickerson Church, Dickerson School, and Nicholson Farm Roads are all relatively short roads in Dickerson that are in the R-200 zone and serve as good examples of rural residential streets that meet the criteria for a rustic road. Perhaps they were considered too residential for consideration in the early 1990s but seem to have become increasingly rustic due to the passage of time.
Dickerson School Road	Dickerson	Big Woods Road to end of road	Rustic	See Dickerson Church Road.
Emory Church Road	Olney	Georgia Avenue (MD 97) to end of county maintenance	Rustic	Was not considered for rustic designation before, but 2005 Olney Master Plan recommended not completing the road; a subsequent residential development near the road did not end up using it for access, so the anticipated land uses along the road changed and made a rustic designation make sense.

Road Name	Area	Extents	Recommendation	History of Nomination
Greenbridge Road	Brookeville	Georgia Avenue (MD 97) to end of county maintenance	Exceptional Rustic	Within the area covered by the 2005 Olney Master Plan. It is unknown why this road was never evaluated for a rustic designation in the past. We suspect it was simply overlooked; it is quite rustic.
Halterman Road	Laytonsville	Hipsley Mill Road to end of county maintenance	Rustic	Within the area covered by the 2006 Damascus Master Plan. It is unknown why this road was never evaluated for a rustic designation in the past. We suspect it was simply overlooked; it is quite rustic.
Holly Grove Road	Cloverly	Norwood Road to end of county maintenance	Rustic	Was nominated by members of the community who want to preserve their small slice of the country on this road that historically served an African American community and still continues to serve descendants of some of the original inhabitants. Was considered for rustic designation in the 2005 Olney Master Plan but planners at the time determined it didn't meet the necessary criteria. Our team reconsidered and found it met the criteria primarily because of its history of serving an African American community, but also because of the visual character of the road.
Holsey Road	Damascus	Ridge Road (MD27) to end of county maintenance	Rustic	This road was considered for a rustic designation in the 1996 RRFMP. Unlike the other roads that were not so classified in 1996, no reason was given for not designating it rustic. Where the 1996 plan would typically justify a non-designation, the text only says: "Holsey Road is a short dead-end road north of Damascus off of Ridge Road (MD 27). The road ends at a farm." It is quite rustic.

Road Name	Area	Extents	Recommendation	History of Nomination
Kings Valley Road	Damascus	Ridge Road (MD27) to Bethesda Church Road	Rustic (Stringtown Road to Bethesda Church Road) Do not designate rustic (Ridge Road to Stringtown Road)	This road was evaluated for the 2006 Damascus Master Plan, where part of the road we recommend as rustic was classified as a "country road" and the other part as a "primary residential street." These classifications were based on land use recommendations in the master plan, but we do not feel like a rustic designation is at odds with the land use recommendations on the road. The RRAC had recommended that it be an Exceptional Rustic Road, but we feel that the land use plan would make that designation problematic and the RRAC agreed upon reconsideration of their recommendation.
Lewisdale Road	Clarksburg	Prices Distillery Road to Frederick County Line	Rustic	Within the Ag Reserve but not covered by any area master plan that would have considered the road for a rustic designation. It is unknown why the road was not in the original "Interim List" of rustic roads, but it meets the criteria for a rustic designation.
Mount Carmel Cemetery Road	Brookeville	Georgia Avenue (MD 97) to end of county maintenance	Rustic	Within the area covered by the 2005 Olney Master Plan. It is unknown why this road was never evaluated for a rustic designation in the past. Perhaps it was thought to be a private road at the time.
Mullinix Mill Road	Damascus	Damascus Road (MD 108) to Howard County Line	Rustic	Within the area covered by the 2006 Damascus Master Plan. It is unknown why this road was never evaluated for a rustic designation in the past. We liked it enough that the cover of the Volume II picture is from this road!

Road Name	Area	Extents	Recommendation	History of Nomination
Nicholson Farm Road	Dickerson	Dickerson Road to Mouth of Monocacy Road	Rustic	See Dickerson Church Road.
Riding Stable Road	Burtonsville	Sandy Spring Road (MD 198) to Prince George's County Line	Do not designate rustic	Was designated "primary residential" in the 1997 Fairland Master Plan with a recommended on-street bike lane. Was considered for a rustic designation in this plan along with Aitcheson Road but had not been evaluated before. We ultimately decided it didn't meet the criteria because it does not appear to serve primarily local traffic, it is only borderline rustic, and the now-recommended bicycle sidepath would further erode its rustic character.
Seneca Road	Potomac	River Road to Rileys Lock Road	Rustic	Within the area covered by the 2002 <i>Potomac</i> Subregion Master Plan. It is unknown why this road was never evaluated for a rustic designation in the past. This short segment was likely just missed during previous planning efforts. It is certainly rustic.
Thurston Road	Comus	Old Hundred Road (MD 109) to Frederick County Line	Rustic	Within the Ag Reserve but not covered by any area master plan that would have considered the road for a rustic designation. It is unknown why the road was not in the original "Interim List" of rustic roads, but it meets the criteria for a rustic designation.



DIVISION OF HIGHWAY SERVICES

DHS Rural Rustic Road Accomplishments

FY17-FY23



FY17: Rural Rustic Roads Serviced

Pavement Management Section:

- 1. Westerly Road 3.5 lane miles tarred and chipped
- 2. Haines Road 1.4 lane miles tarred and chipped
- 3. Trundle Road 1.65 lane miles tarred and chipped
- 4. Mount Ephraim Road 4.97 lane miles tarred and chipped
- 5. Mountain View Road 0.96 lane miles tarred and chipped
- Johnson Drive 1.34 lane miles tarred and chipped

FY17: Rural Rustic Roads Serviced (cont.)

Depot Staff:

- 1. Wildcat Road replaced metal failing pipe under road
- 2. Mullinex Mill Road large scale patching from Long Corner to county line
- **3. Barnesville Road** Repaired guardrail and graded 200 feet of ditch line. Reshaped edge of the road and cut back foliage along road for sight distance. Trimmed around all the guardrails.
- 4. Berryville Road Replaced three pipes and repaired a large wash out, approximately 100 tons of rip rap used.
- **5. Schaeffer Road** resurfaced by contracts unit
- 6. West Offutt Road replaced three pipes, repaired guardrail, and resurfaced small section of the road
- 7. Howard Chapel Road installed two drain pipes under the road, paved .5 mile segment of the road

FY17: Rural Rustic Roads Serviced (cont.)

- 8. Martinsburg Road tar and chipped shoulders and graded 500 ft. of ditch line. Cut back foliage on road for sight distance. Repaired a section of bridge decking and resurfaced a 400 ft. section of the road
- 9. Moore Road replaced four pipes and resurfaced small area of road
- 10. Cattail Road replaced two large pipes and repaired guardrail. Cut out base failures and paved over cut outs
- **11**. **Game Preserve Road** replaced pipe near Clopper Road
- **12. Sugarland Road** installed pipe and resurfaced section
- **13. West Harris Road** repaired large wash out from storm and replaced three pipes
- 14. Edwards Ferry Road replaced guardrail and two pipes, removed guardrail along the entire road
- 15. Hughes Road replaced five pipes and repaired guardrail along the entire road
- **16. Mount Nebo Road** replaced several pipes, repaired guardrail and a large washout



FY17: Rural Rustic Roads Serviced (cont.)

- 17. Poplar Hill Road three pipes added plus turn around added
- **18. Huntmaster Road** numerous guardrail repairs on bridge
- 19. Slidell Road replaced several pipes and resurfaced section of the road



FY18: Rural Rustic Roads Serviced

Pavement Management Section:

- 1. **Poplar Hill Road** 0.9 lane miles tarred and chipped
- 2. Kingsley Road 1.1 lane miles tarred and chipped

Depot Staff:

- 1. Griffith Road stream bank/erosion repairs, realigned stream and armored with imbricated stone
- **2. Rocky Road** replaced failing metal pipe and paved 0.5 mile section of roadway
- 3. Sugarland Road paved large section of roadway
- 4. Mt. Caramel Cemetery Road paved entire road with HMA 280 tons
- 5. Huntmaster Road numerous guardrail repairs on bridge
- 6. West Willard Road repaired two large wash outs and guardrail, replaced seven pipes, and graded 200 ft. of ditch line



FY18: Rural Rustic Roads Serviced (cont.)

- 7. **Comus Road** replaced four pipes and graded about 600 feet of ditch line
- **8. Tshiffely Mill Road** removed huge log jam
- 9. Black Rock Road replaced guard rail and bridge decking
- **10. Cattail Road** Bridge decking repair
- 11. South Glen Road sleeved a pipe near Lockland Road
- **12. Glen Road** graded a ditch line at Falls Road
- 13. Hunting Quarters Road replaced several pipes and graded 500 ft. of ditch line
- **14. Jerusalem Road** replaced two pipes and repaired guard rail
- **15. Sycamore Landing Road** replaced two pipes



FY18: Rural Rustic Roads Serviced (cont.)

Tree Maintenance Section:

- 1. Brookeville Road 5.1 lane miles
- 2. Triadelphia Lake Road 1.4 lane miles
- 3. Kings Valley Road 3 lane miles
- **4. W. Offut Rd.** 3.49 miles
- 5. Edwards Ferry Road 7.29 lane miles
- **6. Davis Mill Road** 7.3 miles
- **7. Brighton Dam Road** 1.234 lane miles
- **8. Stringtown Road** 2.2 lane miles
- 9. River Road 2.7 lane miles
- **10. Brink Road** 15 lane miles
- 11. Sundown Road 8 lane miles



FY19: Rural Rustic Roads Serviced

Pavement Management Section:

1. Schaeffer Road – 5.7 lane miles patched

Depot Staff:

- 1. Huntmaster Road numerous guardrail repairs on bridge
- **2. Club Hollow Road** replaced bridge decking
- 3. Black Rock Road installed asphalt ditch line and repaired guardrail
- **4. Stoney Creek Road** cleaned debris out of dual pipes
- 5. Turkey Foot Road sleeved a pipe, guardrail replacement, and resurfaced by Contracts unit
- 6. Trundle Road replaced two pipes and resurfaced a small section of the road

FY19: Rural Rustic Roads Serviced (cont.)

- 7. **Mouth of Monocacy Road** insalled basin, installed pipe and repaired bridge decking
- **8. West Old Baltimore** replaced two pipes
- **9. Dustin Road** replaced 24 feet of drainage pipe
- **10. Batson Road** replace 20 feet of drainage pipe
- **11**. **Haviland Mill Road** patched all base failures
- **12. Emory Church Road** paved entire road
- **13**. **Tucker Lane** replaced 300 ft. of guardrail

Tree Maintenance Section:

- 1. Hughes Road 3.1 lane miles
- 2. **Sugarland Road** 0.6 lane miles



FY19: Rural Rustic Roads Serviced (cont.)

Tree Maintenance Section:

- 3. White Ground Road 1.88 lane miles
- 4. **Peach Tree Road** 9.5 lane miles
- 5. West Harris Road 1 lane mile
- Slidell Road 2 lane miles
- 7. Hipsley Mill Road 0.5 lane miles



FY20: Rural Rustic Roads Serviced

Pavement Management Section:

Santini Road – 0.96 lane miles patched, milled, and resurfaced

Depot Staff:

- 1. **Prices Distillery Road** intersection improvements, HMA patch and 200 ft of curb installed & replaced failing metal pipe under roadway
- **2. Purdum Road** large scale patching entire roads length
- 3. Gregg Road installed 20ft of double walled HPDE drainage pipe, 15 ton permanent HMA patch
- **4. Huntmaster Road** numerous guardrail repairs on bridge
- 5. Club Hollow Road patched and paved small section of the road. Replaced three pipes and repaired a small washout
- **6. Mouth of Monocacy Road** resurfaced section

FY20: Rural Rustic Roads Serviced (cont.)

- 7. River Road replaced four pipes, repaired guardrails, repaired washouts and removed foliage on entire road
- **8. West Old Baltimore Road** bridge decking replacement
- 9. Mount Ephraim Road replaced several pipes, resurfaced small section of road, and replaced guardrail
- **10. Riley's Lock Road** replaced three pipes and several washouts from large storm
- 11. Whites Ferry Road repaired several large washouts, guard rail, three bridges, replaced large pipes and graded 1500 ft. of ditch line/100 ft. of shoulders.

Tree Maintenance Section:

- 1. Mink Hollow Road 1.6 lane miles
- **2. Peach Tree Road** 3.1 lane miles
- 3. Whites Ferry Road 11.3 lane miles



FY20: Rural Rustic Roads Serviced (cont.)

Tree Maintenance Section:

- 4. River Road 5.1 lane miles
- 5. **Bryant Nursery Road** 3 lane miles
- **6. Oak Hill Road** 2.5 lane miles
- 7. Howard Chapel Road 3.11 lane miles



FY21: Rural Rustic Roads Serviced

Depot Staff:

- 1. Zion Road paved about .25 mile to correct a drainage issue
- 2. South Glen Road resurfaced by Contracts unit and replaced all decking on one lane bridge
- 3. Glen Road resurfaced by Contracts unit and foliage removal
- 4. Wild Cat Road repaired bridge decking and guardrail at Davis Mill Road
- 5. Big Woods Road replaced guardrail, five pipes, 400 ft. of ditch line and resurfaced road
- 6. Montevideo Road repaired guardrail, paved hill, patched parts of road and replaced one pipe
- **7. Wasche Road** resurfaced sections of road graded shoulders

Tree Maintenance Section:

Kingstead Road – 3.1 lane miles



FY22: Rural Rustic Roads Serviced

Pavement Management Section:

- 1. Rocky Road 3.84 lane miles patched
- 2. Hipsley Mill Road 3.5 lane miles tarred and chipped
- 3. Whites Ferry Road 10.2 lane miles patched
- 4. Old Orchard Road 0.86 lane miles tarred and chipped
- 5. **Gregg Road** 3.34 lane miles patched

Tree Maintenance Section:

- 1. West Hunter Road 3 lane miles
- 2. Clarksburg Road 4 lane miles
- 3. Bethesda Church Road 3 lane miles



FY22: Rural Rustic Roads Serviced

Tree Maintenance Section:

- **4. Whites Store Road** 3 lane miles
- 5. Rocky Road 1 lane mile

FY23: Rural Rustic Roads Serviced

Pavement Management Section:

- 1. Willard Road 1.46 lane miles patched, milled, and resurfaced
- 2. River Road 6.20 lane miles included in reclamation project

Depot Staff:

- 1. Martinsburg Road bridge decking repaired
- **2. Glen Mill Road** foliage removal
- **3. Query Mill Road** asphalt curb replacement
- 4. Game Preserve Road guardrail replacement near CSX bridge



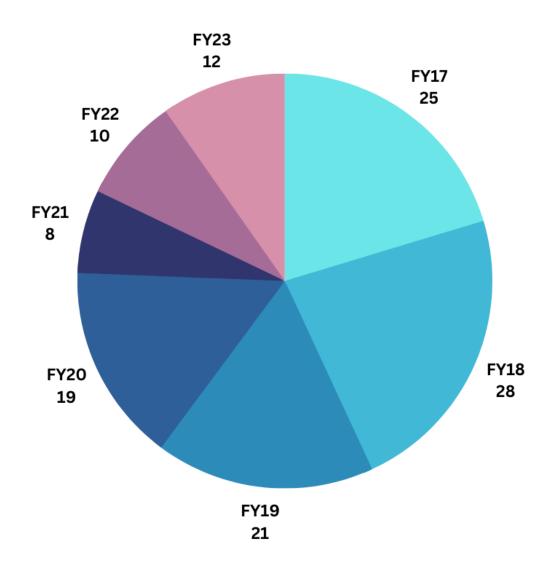
FY23: Rural Rustic Roads Serviced

Tree Maintenance Section:

- 1. Rocky Road 3.8 lane miles
- 2. Watkins Road 0.1 lane miles
- 3. Peach Tree Road 2.4 lane miles
- 4. Moore Road 2.81 lane miles
- 5. Mink Hollow Road 1.6 lane miles
- 6. Wildcat Road 3 lane miles



of Rural Rustic Road Projects by FY



Yearly Rural Rustic Road Accomplishments

- 1. Yearly mowing (usually 4x a year)
- 2. Yearly pothole repair
- 3. All gravel roads are on scheduled maintenance. They are graded and stone is added where it is needed at the time. Dust suppressant is applied after area has been graded.

Depot Staff:

- 1. Riggs Road (twice) repairing washouts, potholes, and adding stone
- 2. South Glen Road (2018-2022) repaired numerous guardrails and made numerous deck repairs on one lane bridge
- 3. Glen Road (2018-2022) repaired numerous guardrails and made numerous deck repairs on one lane bridge
- 4. Stoney Creek Road (2018-2020) numerous guardrail repairs
- 5. Mouth of Monocacy Road (2020-2022) made numerous repairs to wooden bridge

Yearly Rural Rustic Road Accomplishments (cont.)

- 9. West Old Baltimore restore creek after heavy rains and road is graded/stone is added as needed
- **10. Hunting Quarters Road** grade as needed after storms
- 11. River Road grade road yearly and (2020-2023) apply dust suppressant monthly or as needed
- 12. West Harris Road grade road on regular schedule and (2020-2023) apply dust suppressant monthly or as needed



Service Request Statistics 2018-2023

4.5. 1	Depot	Debris Pkup	Pothole	Road Repair	Drainage Repair	Snow	Mow	Other	Guardrail	Total
Aitcheson Ln	Colesville	1	1	-	1	4				7
Avoca Ln	Colesville	9		1						10
Barnesville Rd	Poolesville	13		1	2	3				19
Batchellors Forest Rd	Colesville	7	16	10	3		1	2		39
Batson Rd	Colesville	6	2	2	3	1		1		15
Beallsville Rd	MDSHA									0
Belle Cote Dr	Colesville									0
Bentley Rd	Colesville	2			1	1				4
Berryville Rd	Poolesville	13	1	8	5	2	4			33
Big Woods Rd	Poolesville	12	1	4		1	1			19
Black Rock Rd	Poolesville	11	1	3	4	1		1		21
Boswell Ln	G-West	12	3	4	4		1		1	25
Brighton Dam Rd	Colesville	22	13	6	21	3	1	2		68
Brookeville Rd	G-East	9	5	1	8		1		1	25
Brown Church Rd	Damascus	2			2				1	5
Bryants Nursery Rd	Colesville	7	17	5	1	3	1	1		35
Budd Rd	Poolesville	2					1			3
Burdette Ln	Poolesville	1			3	1	1			6
Burnt Hill Rd	Damascus	12	3	3	3	1	1			23
Cattail Rd	Poolesville	11	9	2	3	1	6			32
Club Hollow Rd	Poolesville	5		1						6
Comus Rd	Poolesville	18	5	2	3					28
Davis Mill Rd	Damascus	34	5	5	4	1	2		3	54
Dickerson Church Rd	Poolesville				1					1
Dickerson School Rd	Poolesville	1			1					2
Dustin Rd	Colesville	18	1	4	12	3	2			40
Edwards Ferry Rd	Poolesville	15	1		2	1	1			20
Elmer School Rd	Poolesville	2								2
Elton Farm Rd	Damascus	6	7	23	14	1				51
Emory Church Rd	Colesville	5	1	11	5		1			23
Frederick Rd	MDSHA									0
Game Preserve Rd	East & West	22	14	8	9		3			56
Glen Mill Rd	G-West	21	9	20	12	3			1	66
Glen Rd	G-West	9	8	12	8	2	1			40
Greenbridge Rd	Colesville	6	1	1	1					9
Gregg Rd	G-East	13	4	5	4				2	28
Haines Rd	Damascus	1								1
Halterman Rd	Damascus	1		1			1			3
Haviland Mill Rd	Colesville	12	2	15	2					31
Hawkes Rd	Damascus	4		3 (1	1	2				10



Service Request Statistics 2018-2023 (cont.)

Road Name	Depot	Debris Pkup	Pothole	Road Repair	Drainage Repair	Snow	Mow	Other	Guardrail	Total
Hipsley Mill Rd	Damascus	5	5	6						16
Holly Grove Rd	Colesville	3								3
Holsey Rd	Damascus	2	7	2						11
Howard Chapel Rd	Damascus	13	9	6	2		4			34
Hoyles Mill Rd	Poolesville	2								2
Hughes Rd	Poolesville	9								9
Hunting Quarter Rd	Poolesville	3								3
Hyattstown Mill Rd	Damascus									0
Jerusalem Rd	Poolesville	4	1	3	5	1				14
Johnson Rd	Colesville	4			3	4	1			12
Jonesville Rd	Poolesville	2	1		1		1			5
Kingsvalley Rd	Damascus	6	7	2	4	2	5			26
Kingsley Rd	Damascus	4			3				1	8
Kingstead Rd	Damascus	22	1	3	3	2				31
Lewisdale Rd	Damascus	3		2	12	5			1	23
Link Rd	Colesville			2						2
Martinsburg Rd	Poolesville	5	2	3						10
Meeting House Rd	Colesville	2				2				4
Montevideo Rd	Poolesville			2		1				3
Moore Rd	Poolesville	7	1	6	2	1				17
Mt Carmel Cemetery Rd	Damascus	1	4	4	1					10
Mt Ephraim Rd	Poolesville	5	1	6		1	1			14
Mt Nebo Rd	Poolesville	5								5
Moutain View Rd	Damascus									0
Mouth of Monocacy Rd	Poolesville	14	4	2		2				22
Moxley Rd	Damascus	9	1	2	4					16
Mullinix Mill Rd	Damascus	12	5	2	5		1			25
Nicholson Farm Rd	Poolesville	0								0
Oak Hill Rd	Colesville	10	2		2					14
Old Bucklodge Ln	Poolesville	14			1					15
Old Hundred Rd	MDSHA									0
Old Orchard Rd	Colesville	5	3	6	4	1	1			20
Old River Rd	Pooles	2								2
Peach Tree Rd	Pooles	28	2	12	20	1	1			64
Pennyfield Lock Rd	G-West	6	1	2						9
Poplar Hill Rd	Poolesville	2	1	4	8	3				18
Prerscott Rd	Damascus		1	(4	·5)	1				2



Service Request Statistics 2018-2023 (cont.)

Road Name	Depot	Debris Pkup	Pothole	Road Repair	Drainage Repair	Snow	Mow	Other	Guardrail	Total
Prices Distillery Rd	Damascus	2	4	3	1	1				11
Purdum Rd	Damascus	3	1	1		1				6
Query Mill Rd	G-West	19	13	14	6		2			54
Riggs Rd	G-East	13		1	1					15
Rileys Lock Rd	Poolesville	3	2	2						7
River Rd	Poolesville	23	5	11	4	1				44
Rocky Rd	Damascus	17	1	10	4	2	3			37
Santini Rd	Colesville	6	5	5	1		1			18
Schaeffer Rd	Poolesville	11	6	5	5		4			31
Slidell Rd	Poolesville	4	4	4	4		2			18
South Glen Rd	G-West	2	8	2	2	1				15
Stoney Creek Rd	G-West	13	7	3	3		1		1	28
Stringtown Rd	Damascus	11	3	2	12	4	5			37
Sugarland Ln	Poolesville	1	2	1						3
Sugarland Rd	Poolesville	5	1	11	1	2				20
Sugarloaf Mountain Rd	Poolesville	0								0
Swains Lock Rd	G-West	4	1	4	1	1				11
Sycamore Landing Rd	Poolesville	0	0	0	0	0				0
Thurston Rd	Poolesville	2			1					3
Triadelphia Lake Rd	Colesville	4	1	2			1			8
Trundle Rd	Poolesville	1			1	1				3
Tschiffley Mill Rd	Poolesville	5		9						14
Tucker Ln	Colesville	20	4	6	10	5	1		5	51
Turkey Foot Rd	G-West	34	13	14	5	2	2	2		72
Violettes Lock Rd	Poolesville	0	0	0	0	0	0			0
Wasche Rd	Poolesville	8		7	1	1				9
West Harris Rd	Poolesville	2	1	4						7
West Hunter Rd	Poolesville	1			2		1			4
West Offutt Rd	Poolesville	0	0	0	0	0	0			0
West Old Baltimore Rd	Poolesville			1					1	2
West Willard Rd	Poolesville	1	1							2
Westerly Rd	Poolesville	4		(46	3)					4



CategoryTransportationDate Last Modified05/22/23SubCategoryHighway MaintenanceAdministering AgencyTransportationPlanning AreaCountywideStatusOngoing

EXPENDITURE SCHEDULE (\$000s)

Cost Elements	Total	Thru FY22	Rem FY22	Total 6 Years	FY 23	FY 24	FY 25	FY 26	FY 27	FY 28	Beyond 6 Years
Planning, Design and Supervision	11,620	271	2,402	8,947	1,387	1,387	1,664	1,503	1,503	1,503	-
Site Improvements and Utilities	10	10	-	-	-	-	-	-	-	-	-
Construction	225,891	169,512	326	56,053	8,613	9,613	9,336	9,497	9,497	9,497	-
Other	356	356	-	-	-	-	-	-	-	-	-
TOTAL EXPENDITURES	237,877	170,149	2,728	65,000	10,000	11,000	11,000	11,000	11,000	11,000	-

FUNDING SCHEDULE (\$000s)

Funding Source	Total	Thru FY22	Rem FY22	Total 6 Years	FY 23	FY 24	FY 25	FY 26	FY 27	FY 28	Beyond 6 Years
Current Revenue: General	1,865	1,865	-	-	-	-	-	-	-	-	-
G.O. Bond Premium	9,000	9,000	-	-	-	-	-	-	-	-	-
G.O. Bonds	211,483	154,755	2,728	54,000	5,651	4,349	11,000	11,000	11,000	11,000	-
Land Sale	11,000	-	-	11,000	4,349	6,651	-	-	-	-	-
PAYGO	1,617	1,617	-	-	-	-	-	-	-	-	-
Recordation Tax Premium (MCG)	2,912	2,912	-	-	-	-	-	-	-	-	-
TOTAL FUNDING SOURCES	237,877	170,149	2,728	65,000	10,000	11,000	11,000	11,000	11,000	11,000	-

APPROPRIATION AND EXPENDITURE DATA (\$000s)

Appropriation FY 24 Request	11,000	Year First Appropriation	FY05
Cumulative Appropriation	182,877	Last FY's Cost Estimate	237,877
Expenditure / Encumbrances	172,562		
Unencumbered Balance	10,315		

PROJECT DESCRIPTION

This project provides for the permanent patching and resurfacing of rural and residential roadways using durable hot mix asphalt to restore long-term structural integrity to the aging rural and residential roadway infrastructure. The County maintains a combined total of 4,324 lane-miles of rural and residential roads. Preventative maintenance includes full-depth patching of distressed areas of pavement in combination with a new hot mix asphalt wearing surface of 1-inch to 2-inches depending on the levels of observed distress. A portion of this work will be performed by the County in-house paving crew.

PROJECT JUSTIFICATION

In FY09, the Department of Transportation instituted a contemporary pavement management system. This system provides for systematic physical condition surveys. The surveys note the type, level, and extent of residential pavement deterioration combined with average daily traffic and other usage characteristics. This information is used to calculate specific pavement ratings, types of repair strategies needed, and associated repair cost, as well as the overall Pavement Condition Index (PCI) of the entire residential network. The system also provides for budget optimization and recommending annual budgets for a systematic approach to maintaining a healthy residential pavement inventory.

OTHER

The design and planning stages, as well as project construction, will comply with the Department of Transportation (DOT), Maryland State Highway Administration (MSHA), Manual on Uniform Traffic Control Devices (MUTCD), American Association of State Highway and Transportation Officials (AASHTO), and American with Disabilities Act (ADA). Rural/residential road mileage has been adjusted to conform with the State inventory of road mileage maintained by the State Highway Administration (SHA). This inventory is updated annually.

FISCAL NOTE

\$57 million is the annual cost required to achieve the current Countywide Pavement Condition Index of 66 for Residential and rural roads. \$60 million is the annual requirement to achieve a Countywide Pavement Condition Index of 70 for residential rural roads. In FY23 and FY24, funding switch replacing GO Bonds with Land Sale Proceeds.

DISCLOSURES

Expenditures will continue indefinitely.

COORDINATION

Washington Suburban Sanitary Commission, Washington Gas Light Company, PEPCO, Cable TV, Verizon, United States Postal Service.



Residential and Rural Road Rehabilitation (P500914)

Category
SubCategory
Planning Area

Transportation
Highway Maintenance
Countywide

Date Last Modified Administering Agency Status 05/22/23
Transportation
Ongoing

EXPENDITURE SCHEDULE (\$000s)

Cost Elements	Total	Thru FY22	Rem FY22	Total 6 Years	FY 23	FY 24	FY 25	FY 26	FY 27	FY 28	Beyond 6 Years
Planning, Design and Supervision	7,762	11	461	7,290	1,215	1,215	1,215	1,215	1,215	1,215	-
Construction	120,891	79,581	-	41,310	6,885	6,885	6,885	6,885	6,885	6,885	-
Other	44	44	-	-	-	-	-	-	-	-	-
TOTAL EXPENDITURES	128,697	79,636	461	48,600	8,100	8,100	8,100	8,100	8,100	8,100	-

FUNDING SCHEDULE (\$000s)

Funding Source	Total	Thru FY22	Rem FY22	Total 6 Years	FY 23	FY 24	FY 25	FY 26	FY 27	FY 28	Beyond 6 Years
G.O. Bonds	106,517	65,556	461	40,500	8,100	2,332	5,768	8,100	8,100	8,100	-
Land Sale	8,100	-	-	8,100	-	5,768	2,332	-	-	-	-
Recordation Tax Premium (MCG)	14,080	14,080	-	-	-	-	-	-	-	-	-
TOTAL FUNDING SOURCES	128,697	79,636	461	48,600	8,100	8,100	8,100	8,100	8,100	8,100	-

APPROPRIATION AND EXPENDITURE DATA (\$000s)

Appropriation FY 24 Request	8,100	Year First Appropriation	FY09
Cumulative Appropriation	88,197	Last FY's Cost Estimate	128,697
Expenditure / Encumbrances	80,109		
Unencumbered Balance	8,088		

PROJECT DESCRIPTION

This project provides for the major rehabilitation of residential and rural roadways in older communities to include extensive pavement rehabilitation and reconstruction including the associated rehabilitation of ancillary elements such as under drains, sub-grade drains, and installation and replacement of curbs and gutters. This project will not make major changes to the location or size of existing drainage structures, if any. Pavement rehabilitation includes the replacement of existing failed pavement sections by the placement of an equivalent or increased pavement section. The rehabilitation usually requires the total removal and replacement of failed pavement exhibiting widespread areas of fatigue related distress, base failures and sub-grade failures.

PROJECT JUSTIFICATION

In FY09, the Department of Transportation instituted a contemporary pavement management system. This system provides for systematic physical condition surveys. The physical condition surveys note the type, level, and extent of residential pavement

deterioration combined with average daily traffic and other usage characteristics. This information is used to calculate specific pavement ratings, types of repair strategies needed, and associated repair costs, as well as the overall Pavement Condition Index (PCI) of the entire residential network. The system also provides for budget optimization for a systematic approach to maintaining a healthy residential pavement inventory. The updated 2019 pavement condition survey indicated that 276 lane-miles (or 6 percent) of residential pavement have fallen into the lowest possible category and are in need of structural reconstruction. Typically, pavements rated in this category require between 15-20 percent permanent patching per lane-mile. Physical condition inspections of residential pavements will occur on a 2-3 year cycle.

OTHER

Hot mix asphalt pavements have a finite life of approximately 20 years based upon a number of factors including but not limited to: original construction materials, means and methods, underlying soil conditions, drainage, daily traffic volume, other loading such as construction traffic and heavy truck traffic, age, and maintenance history. A well maintained residential road carrying low to moderate traffic levels is likely to provide a service life of 20 years or more. Conversely, lack of programmed maintenance will shorten the service life of residential roads considerably, in many cases to less than 15 years before rehabilitation is needed.

FISCAL NOTE

\$57 million is the annual cost required to maintain the current Countywide Pavement Condition Index of 66 on residential and rural roads. \$60 million is the annual requirement to achieve a Countywide Pavement Condition Index of 70 for residential and rural roads. Related CIP projects include Permanent Patching: Residential/Rural Roads (No. 501106) and Residential and Rural Road Rehabilitation (No. 500914). In FY24 and FY25, there is a switch in funding between GO Bond and Land Sale Proceeds.

DISCLOSURES

A pedestrian impact analysis has been completed for this project. Expenditures will continue indefinitely.

COORDINATION

Washington Suburban Sanitary Commission, Washington Gas Light Company, Montgomery County Department of Permitting Services, PEPCO, Cable TV, Verizon, Montgomery County Public Schools, Regional Services Centers, Community Associations, Commission on People with Disabilities.

DAWN LUEDTKE
COUNCILMEMBER
DISTRICT 7

July 13, 2023

FROM: Councilmember Luedtke

TO: Members of the Transportation & Environment (T&E) Committee

SUBJECT: Rustic Roads - Bill 30-23 and Master Plan Update

Chair Glass and Councilmembers Balcombe and Stewart,

Rustic roads are reminders of the County's past and its agricultural history. Those who have provided input on the Rustic Roads Functional Master Plan or Bill 30-23 regarding the Rustic Roads Advisory Committee (RRAC) agree that safe travel and functional roads are paramount, in addition to preserving this history.

As the representative for District 7, which includes the Agricultural Reserve and a number of current and proposed Rustic Roads, I have consistently heard maintenance concerns from those who rely most on these roads. Issues include overhanging tree limbs that make it difficult or impossible for large farm vehicles and equipment to pass through, roads without defined edges or curbs that lead to erosion, and dust created from rock or gravel in unpaved roads that contain hazardous chemicals and damage adjacent crops. For those who must use these routes every day, these conditions create safety concerns and in some cases a burden on their business operations and livelihoods.

Improving preventive and routine maintenance of Rustic Roads will require a strong implementation plan by the Montgomery County Department of Transportation (MCDOT) and adequate budget resources. I believe there are actions the Council can take with both Bill 30-23 and the Rustic Roads Master Plan to support future implementation and the appropriate balance of public input on needed maintenance. Thank you for your consideration of the following proposed amendments:

Bill 30-23, Rustic Roads Program - Rustic Roads Advisory Committee

1. Add language to Lines 26-28 specifying these three members representing commercial farm operators are commodity farmers, as recommended in the letter from the

Agricultural Advisory Committee on circle pages 28-30 of the analyst packet for the July 17 T&E Committee worksession. Unburdened access to roads is most critical for this type of farming operation because it involves large vehicles and equipment.

- 2. Change lines 40-49 to make it more clear that at-large members should regularly use Rustic Roads and remove the examples in the original bill as recommended by the Rustic Roads Advisory Committee in their July 11 testimony before the Council (attached). If further clarification needs to be provided on who an at-large member may be, language should be included to better ensure representation from table crop farmers, agritourism operators, or farmers other than the three commercial farmland representatives required earlier in the bill.
- 3. Add language to ensure MCDOT reports Rustic Roads maintenance requests, a summary of maintenance that did take place, and the costs of those maintenance activities to the RRAC so it can include this information in its annual status report.

Rustic Roads Functional Master Plan

- 1. Support the Planning Board Final Draft language regarding revisions to the Executive Regulation governing maintenance of Rustic Roads and MCDOT procedures and practices. I also support Council Staff recommendations to establish a timeline for a comprehensive review of the Executive Regulation and to split Rustic Roads from Residential Roads into separate projects in the capital and operating budgets.
- 2. Batchellors Forest Road: Support the Planning Board Final Draft recommendation to reclassify the westernmost section of this road as a Neighborhood Collector given the amount of traffic volume in this specific section. I also support MCDOT's recommendation to consider reclassifying more sections of this road, in particular the section around William H. Farquhar Middle School, which is a major school that in 2022-2023 had a total enrollment of 674 students¹.
- 3. Holsey Road: I oppose the Planning Board Final Draft recommendation to reclassify this street as a Rustic Road because of the safety concerns and needed upgrades identified by the residents who live along or near the road. Many of these residents have close, historic ties to this road and this area of Damascus. Given the need to update maintenance standards and the effort required to establish and fund any new processes, Holsey Road should not be reclassified to Rustic at this time.

Cc: Livhu Ndou, Legislative Attorney Glenn Orlin, Senior Analyst

100 Maryland Avenue • Rockville, Maryland 20850 240-777-7860 • Councilmember.Luedtke@montgomerycountymd.gov www.montgomerycountymd.gov

¹ MCPS: Schools At A Glance; Accessed July 13, 2023

Resolution No.:
Introduced:

Adopted:

July 25, 2023

COUNTY COUNCIL FOR MONTGOMERY COUNTY, MARYLAND
SITTING AS THE DISTRICT COUNCIL FOR THAT PORTION
OF THE MARYLAND-WASHINGTON REGIONAL DISTRICT
WITHIN MONTGOMERY COUNTY, MARYLAND

By: County Council

SUBJECT: Approval of Rustic Roads Functional Master Plan Update

1. On February 24, 2023, the Montgomery County Planning Board transmitted to the County Executive and the County Council the February 2023 Planning Board Draft of the Rustic Roads Functional Master Plan Update.

2. The February 2023 Planning Board Draft of the Rustic Roads Functional Master Plan Update contains the text and supporting maps for a comprehensive amendment to the approved and adopted 1996 Rustic Roads Functional Master Plan, as amended. It also amends the Master Plan of Highways & Transitways, as amended, and Thrive Montgomery 2050 (2022). This plan also amends the following area master plans, as amended: Clarksburg Master Plan & Hyattstown Special Study Area (1994), Fairland Master Plan (1997), Cloverly Master Plan (1997), Sandy Spring/Ashton Master Plan (1998), Potomac Subregion Master Plan (2002), Olney Master Plan (2005), Damascus Master Plan (2006), Great Seneca Science Corridor Master Plan (2010), 10 Mile Creek Area Limited Amendment (2014), Sandy Spring Rural Village Plan (2015), MARC Rail Communities Sector Plan (2019), and the Ashton Village Center Sector Plan (2021).

3. On April 18, 2023, the County Council held a public hearing on the February 2023 Planning Board Draft of the Rustic Roads Functional Master Plan Update, which was referred to the Council's Transportation and Environment Committee for review and recommendations.

4. On July 17, 2023, the Transportation and Environment Committee held a work session to review the February 2023 Planning Board Draft of the Rustic Roads Functional Master Plan Update.

5. On July 25, 2023, the County Council reviewed the February 2023 Planning Board Draft of the Rustic Roads Functional Master Plan Update and the recommendations of the Transportation and Environment Committee.

 Page 2 Resolution No.:

41 **Action** 42 43 The County Council for Montgomery County, Maryland, sitting as the District Council for that 44 portion of the Maryland-Washington Regional District in Montgomery County, Maryland, 45 approves the following resolution: 46 47 The Planning Board Draft of the Rustic Roads Functional Master Plan Update, dated February 48 2023, is approved with revisions. County Council revisions to the Planning Board Draft of the 49 Rustic Roads Functional Master Plan Update are identified below. Deletions to the text of the 50 Plan are indicated by [brackets], additions by underscoring. 51 52 All page references in this section are to Volume I: The Plan of the February 2023 Planning 53 Board Draft of the Rustic Roads Functional Master Plan Update. 54 55 Revise the third paragraph of the "Rustic Roads Program in County Code" section Page 6 56 as follows: 57 Article 8 also defines the membership and duties of the Rustic Roads Advisory 58 59 Committee. The committee is currently composed of [seven] <u>nine</u> citizen 60 members appointed by the County Executive and confirmed by the County 61 Council. [In an effort to increase the diversity of the Committee, this plan 62 recommends increasing the membership to nine and reconfiguring the 63 membership criteria. See the Implementation chapter for more details about the 64 proposed membership changes.] The RRAC reviews and advises the County 65 Executive, County Council, Planning Board, Montgomery County Department of 66 Transportation, Department of Permitting Services, and other county agencies on 67 matters concerning rustic roads. Members review and comment upon roadway 68 classifications, policies, subdivision applications, and regulations and promote 69 public awareness of the Rustic Roads Program. 70 71 Page 10 Revise the first sentence of the second paragraph in the "Thrive Montgomery 72 2050" section as follows: 73 74 [The current draft of] *Thrive Montgomery 2050* maintains agriculture as the 75 primary land use in the Agricultural Reserve but supports maximizing the benefits 76 of the Reserve to all county residents by providing numerous opportunities for 77 outdoor recreation and agritourism. 78 79 Page 11 Remove the last sentence: 80 81 The SRT also included a walking tour along rustic Frederick Road in 82 Hyattstown.] 83 84 Page 15 Revise the last sentence of the "Equity" section as follows: 85

Page 3 Resolution No.:

86 87 88 89 90		[Changes] <u>Due to recommendations in earlier drafts of this plan, the County Council enacted changes</u> to the membership criteria for the Rustic Roads Advisory Committee [proposed in this plan are] intended to increase the diversity of the Committee.
91 92 93	Page 22	Revise the first sentence under "(2) Is a narrow road intended for predominantly local use" as follows:
94 95 96 97		The roadway width for roads that are recommended as rustic varies from 10 feet for a small gravel road such as Tschiffely Mill Road to [22] <u>24.5</u> feet for Old Hundred Road (MD 109).
98 99	Page 22	Revise the final paragraph on page 22 as follows:
100 101 102 103 104 105 106		The 1996 RRFMP established a general guideline of a maximum of 3,000 trips (specified as "average annual daily traffic" or AADT) for a rustic road, although other criteria can have more weight when classifying the roads. [A few existing rustic roads have counts higher than this, notably those in the Potomac Subregion, where some roads have higher counts due to the two-lane road policy in that area.] The five roads in the program at the outset of this master plan update that exceed 3,000 AADT are shown in Table 1.
107 108 109 110 111 112 113 114	Page 23	Revise the text following Table 1, Roads with High Traffic Counts, as follows: In part due to their high traffic counts, this plan removes Frederick Road and a segment of Old Hundred Road from the Rustic Roads Program. [These] The traffic counts [and the road segments they apply to] for these two roads are discussed in the [individual road profiles] individual road recommendations; Glen Road is discussed below.
115 116 117 118 119 120 121	Page 23	Revise the first sentence of the third paragraph as follows: The rustic segment of Glen Road has [one of] the highest traffic count[s] of the rustic roads, with a 2019 AADT count of [5031] 5,031 trips, which is considerably higher than the 3,000-trip threshold used in the 1996 <i>Rustic Roads Functional Master Plan</i> .
122 123 124 125 126 127 128 129	Page 26	Revise the second sentence of the paragraph between Tables 2 and 3 as follows: Out of the 19 nominated roads not removed from consideration, [only Riding Stable Road, the nominated section of Brighton Dam Road,] three roads and one portion of Kings Valley Road are not recommended as rustic or exceptional rustic.
130 131	Pages 26-27	Revise the following row in Table 3, Recommendations for Nominated Roads:

Page 4 Resolution No.:

	Road Name	Area	Extents	Recommendation
	Holsey Road	Damascus	Ridge Road (MD 27) to end of county maintenance	[Rustic] Do not designate rustic
132				
133	Page 28	Revise the first sentence	e of the "Roads with No Ma	jor Changes" section as
134		follows:		
135				
136			ne of the 99 roads currently i	± 0
137		_	not affect their designation in	n the program or change any
138		significant features.		
139				
140	Pages 28-29	Revise Table 4, Roads	with No Major Changes, to	remove Bentley Road and
141		Meeting House Road.	·	

Pages 29-30 Revise Table 5, Extent Changes for Existing Rustic Roads, to add the following rows:

Page 32

of the profile.

Road Name	Extent Changing	Old Extent	New Extent
Bentley Road	Southern	Olney-Sandy Spring	Sandy Spring Museum entry
		Road (MD 108)	<u>drive</u>
Meeting House	<u>Northern</u>	Olney-Sandy Spring	CRN/R-200 boundary on the
Road		Road (MD 108)	east side of the road

Pages 30-31 Revise Table 6, Rustic Roads with Incomplete Descriptions, for Frederick Road (MD 355) as follows:

Road Nam	e Classification	Extents	Notes
C	Master Plan and Hyattst 0 and appendix pp. 34-42	town Special Study Area (1994) 2)	
Frederick Road (MD 355)	Rustic	Between recommended Hyattstown Bypass intersections	[In Hyattstown Historic District] Recommended for removal
Page 31	* *	ce as follows: s were written for each of these roads and the blue page symbol shown about	

(56)

Revise the first sentence of the second full paragraph as follows:

Page 5 Resolution No.:

159		[Two] Three roads lacking a complete description, Frederick Road, Link Road,
160		and Boswell Lane, are recommended for removal from the program as discussed
161		[below] in the recommendations for individual roads.
162		
163	Pages 32-33	Revise Table 7, Roads with Changes to Significant Features, to add the following

Pages 32-33 Revise Table 7, Roads with Changes to Significant Features, to add the following row:

F	Road Name Master Plan
Elton Farm	Road Rustic Roads
Pages 33-34	Revise Table 8, Rustic Roads Recommend as Exceptional Rustic, to remove Elton Farm Road.
Page 34	Revise the final sentence of the paragraph under Roads to Be Removed from the Program as follows:
	These roads are shown in Table [7] <u>9</u> along with their recommended classification from [the current road code types;] the <i>Complete Streets Design Guide</i> [recommendation is also shown].
Page 34	Revise the title of Table 9, Roads Currently Recommended to Be Removed from the Program as follows:
	Table 9, Roads [Currently Recommended] to Be Removed from the Program
	Remove the "Recommended Classification" column.

Road Name	Master Plan	Current Designation	Complete Streets Design Guide Class.
Frederick Road	Clarksburg	Rustic	Country Connector
(MD 355)			
Link Road	Cloverly	Rustic	[Unclassified] Country Road

Revise Table 9 to add or revise the following rows:

	(MD 355)			
	Link Road	Cloverly	Rustic	[Unclassified] Country Road
186				
187	Page 35	Revise Figure 4,	Rustic Roads as	Recommended, to reflect the final status of
188		roads in the plan.		
189				
190	Pages 36-43	Revise Table 10,	Summary of Cr	iteria Evaluation of Existing and Nominated
191	_	Rustic Roads, as	follows:	-
192				
193		Revise the third of	olumn header o	f Table 10 as follows:
194				
195		Natural, agricultu	ıral, or historic f	eatures are predominant; compatible land use
196		goals and zoning	•	• - •

Page 6 Resolution No.:

197 198

Revise the following rows in Table 10:

					Rusti	С			Excep	tional	Rustic
Adopted as Rustic (R) or Exceptional Rustic (E)	Road Name	Natural, agricultural, or historic features are predominant	Narrow, intended for local use	Traffic volume consistent with rustic road	Has outstanding natural features along its borders, such as native vegetation, stands of trees, stream valleys	i) O Has outstanding vistas of farm fields and rural landscape or کی buildings	Provides access to historic resources, follows historic alignments, or highlights historic landscapes	Crash history does not suggest unsafe conditions	Significant contribution to natural, agricultural, or historic characteristics	Has unusual features found on few other roads in the county	Wore negatively affected by modifications than would most other roads in the program
R	Bentley Road: Sandy Spring Museum entry drive to end of road	✓	✓	✓	✓	✓	✓	✓			✓
[E]	Elton Farm Road	~	✓	✓	✓		✓	✓	✓	[~]	✓
[R]	Frederick Road (MD 355): Old Hundred Road (MD 109) to Frederick County line	~	[]				✓	✓	✓		✓
[R]	Holsey Road	[/]	✓	✓		✓	✓	✓	✓		
E	Meeting House Road: [Olney-Sandy Spring Road (MD 108)] CRN/R-200 boundary on east side of road to end of county maintenance	✓	✓	✓	✓	✓	✓	✓	✓	✓	✓

199 200

201

Pages 44-45 Revise the following rows in Table 11, Exceptional Rustic Road Classifications:

Min. ROW Road **Road Name** Limits Designation Width Entire road: Howard Chapel Road to end of 80'] [E-28 Elton Farm Road road [Olney-Sandy Spring Road (MD 108)] Meeting House CRN/R-200 boundary on the east side of Road E-34 60' the road to end of county maintenance

202203

Update all Road Designations as appropriate.

204205

Pages 45-48 Revise the following rows in Table 12, Rustic Road Classifications:

206

Page 7 Resolution No.:

Road Designation	Road Name	Limits	Min. ROW Width
R-78	Bentley Road	[Entire road: Olney-Sandy Spring Rd (MD 108)] Sandy Spring Museum entry drive to end of the road	70'
<u>R-?</u>	Elton Farm Road	Entire road: Howard Chapel Road to end of road	<u>70'</u>
[R-54	Frederick Road (MD 355)	Old Hundred Road (MD 109) to Frederick County line	80']
[R-68	Holsey Road	Entire road: Ridge Road (MD 27) to end of county maintenance	70']

207208

209

210

211

Update all Road Designations as appropriate.

Page 49

Add the following rows to Table 13, Other Roadway Classification:

Map Key	Road Name	Limits	Min. ROW Width
		Country Connector	
CC-?	Frederick Road (MD 355)	Old Hundred Road (MD 109) to Frederick County line	60'
		Country Road	
CR-?	Bentley Road	Olney-Sandy Spring Rd (MD 108) to Sandy Spring Museum entry drive	70'
CR-?	Holsey Road	Entire road: Ridge Road (MD 27) to end of county maintenance	70'
CR-?	Meeting House Road	Olney-Sandy Spring Rd (MD 108) to the CRN/R-200 boundary on the east side of the road	60'

212213

Update all Map Keys as appropriate.

214215

Page 50

Revise Figure 5, Roadway Classifications, to reflect the final status of roads in the plan.

216217218

Page 51 Revise the "Rustic Roads Advisory Committee" section to reflect the changes approved by Bill 30-23.

219220

Page 52 Remove the final sentence from the "Rustic Roads Advisory Committee" section:

221222223

[See the recommendations below for proposed changes to the Committee's membership and defined responsibilities.]

224225226

227

Pages 58-59 Remove the "Rustic Roads Advisory Committee Changes" section. Renumber any recommendations that follow this section.

Page 8 Resolution No.:

228 Page 64 Remove the "Appendixes" heading from above the Individual Road 229 Recommendations section so that it is the final section of the previous chapter 230 rather than a plan appendix. 231 232 Revise the first recommendation for Batchellors Forest Road as follows: Page 66 233 234 Update western extent to the Washington Christian Academy entry drive. 235 Reclassify the segment between Georgia Avenue and the entry drive as a 236 neighborhood connector. 237 238 Page 68 Revise recommendation for Bentley Road as follows: 239 240 [No new recommendations.] 241 242 Recommendation: 243 244 Update southern extent to the Sandy Spring Museum entry drive 245 (approximately 265 feet north of Olney-Sandy Spring Road [MD 108]). 246 Reclassify Bentley Road as a country road south of the museum entry 247 drive. 248 249 For the first 200 feet north of MD 108, the property on the west side of 250 Bentley Road is in the CRN zone. It is occupied by a gas station, food 251 market, and auto mechanic shop, with the latter two in a three-story 252 building resembling a small office building. There is concrete curbing 253 along the gas station property. Immediately to the north of the service 254 station, the land is zoned RE-1 and within the Sandy Spring/Ashton Rural 255 Village Overlay zone. 256 257 The Sandy Spring Museum entry drive is on the east side of Bentley Road 258 approximately 265 feet north of the center of its intersection with MD 108. 259 This is the only vehicular entrance to the museum's parking lot, which 260 currently has 35 spaces but has been approved for a total of 47. A new exit-only connection from the Sandy Spring Museum parking lot onto 261 Bentley Road has been approved approximately 600 feet north of MD 108. 262 263 The museum property and the remainder of the properties along Bentley 264 Road north of the service station are in the RC zone. 265 266 The new northern exit point from the parking lot is only expected to be used to assist with circulation for occasional events and is not expected to 267 268 generate large volumes of traffic on a regular basis. On the other hand, the 269 CRN zoning, the service station and office building, and the presence of 270 concrete curbing on the southernmost segment of the road indicate a land use and zoning designation that are incompatible with rural character. 271 272 Although the Sandy Spring Museum does not generate much daily traffic,

273

the many events throughout the year indicate that the initial segment of the

Page 9 Resolution No.:

274		road is not intended only to serve local traffic. The rustic road should
275		begin past the museum entry drive. The segment south of the entry drive
276		should be reclassified as a country road.
277		
278279	Page 68	Revise recommendation for Boswell Road as follows:
280 281		Remove the road from the Rustic Roads program. <u>Reclassify Boswell Road as a neighborhood connector.</u>
282		
283 284	Page 69	Revise the final sentence of the Boswell Road recommendation as follows:
285 286		The road should be reclassified [primary residential] <u>as a neighborhood connector</u> .
287 288	Page 70	Revise the first recommendation for Brookeville Road as follows:
289		
290 291		Update eastern extent to new roundabout at the Brookeville Bypass. <u>Reclassify</u> the segment between the roundabout and old MD 97 as a country road.
292	Daga 72	Revise the first recommendation for Dustin Road as follows:
293 294	Page 73	Revise the first recommendation for Dustin Road as follows.
295		Update the eastern extent of Dustin Road to the roundabout at Old Columbia Pike.
296		Reclassify the segment between the roundabout and Columbia Pike (US 29) as a
297		country road.
298		country road.
299	Page 74	Replace the "change classification" symbol with a "revised significant feature"
300	1 480 / 1	symbol for the second Elton Farm Road recommendation. Revise the second
301		recommendation as follows:
302		
303		• [Change designation from rustic to exceptional rustic.
304		[Change designation from rustic to exceptional rustic.
305		Both the paved and unpaved sections of this road wind gently through the
306		natural environment while offering views of the countryside and historic
307		resources. The road has a gravel surface for about half its length. This road
308		would be very negatively impacted if it were to be improved.]
309		
310		• Replace "unpaved road" with "narrow road with trees close to road" as a
311		significant feature of the road.
312		
313		Both the paved and unpaved sections of this road wind gently through the
314		natural environment while offering views of the countryside and historic
315		resources. The road has a gravel surface for about half its length. Although
316		gravel surfaces are typically noted as significant features of rustic and
317		exceptional rustic roads, one section of the gravel portion of Elton Farm Road
318		has proved to be particularly problematic whenever there is a heavy rainstorm,
319		requiring repeated trips by maintenance crews every year to repair the

Page 10 Resolution No.:

damage. Although Executive Regulations allow road surfaces to be altered to reduce maintenance problems, such work requires protecting the significant features of the road, which would be difficult if the significant feature were the road surface itself.

Elton Farm Road is a narrow, mostly one-lane road winding through wooded areas and along tree-lined fields. These trees and the width of the road are a significant part of the experience of travelling down the road and should be added as a significant feature.

Page 74 Revise recommendation for Frederick Road (MD 355) as follows:

• [Approve the new road profile and significant features.

When Frederick Road was classified rustic in 1994, the master plan, in its technical appendix, acknowledged the road's historic alignment and the enclosed feel provided by the trees and the closeness of the buildings to the roadway. The plan specified "[t]he roadway setting, as it goes through the historic district, and the connection between the road and the adjacent houses" as significant features.]

• Remove the road from the Rustic Roads program. Reclassify the rustic segment as a country connector.

The segment of MD 355 between MD 109 and the Frederick County line through Hyattstown has been classified as a Rustic Road since the program began in 1994. The Technical Appendix from the 1994 Clarksburg Master Plan demonstrated that the road met the criteria for a rustic classification, but that the Planning Board and County Council had concerns with designating a segment of MD 355 rustic. The main justification for a rustic classification is that the road is in an area where historic features predominate, but the road was only able to meet the criterion of being low volume and for predominantly local use due to several recommendations in the plan: closing the I-270 interchange at MD 109; constructing a new interchange to the north of the Frederick-Montgomery County line to connect directly to MD 75 north of Hyattstown; and building a bypass to route the main flow of MD 355 traffic to the east of Hyattstown. According to the Technical Appendix, the traffic volume in 1990 was approximately 9,200 daily trips south of MD 109 (no traffic volume was available for the rustic segment of the road, which is north of MD 109). The most recent analysis indicates that there are now close to 16,000 daily trips on the segment of Frederick Road between MD 109 and the Frederick County Line. This is over five times the general guideline of 3,000 daily trips for a low-volume road. With only one serious crash in the six-year study period from 2015-2020 out of 20 total non-intersection crashes, however, the road does not appear to be unsafe.

328329330

325

326

327

331332333

334

335336

337

338339340

341

342343344

353

364365

363

361362

Page 11 Resolution No.:

366 The rustic designation of Frederick Road is entirely within the Hyattstown 367 Historic District, which largely controls the streetscape. Because it is unlikely 368 that the transportation projects recommended in the 1994 Clarksburg Master 369 Plan will be built in the foreseeable future and the non-local traffic volume is high, the road fails to meet the criteria for a rustic classification and should be 370 371 reclassified as a country connector, consistent with the classification of MD 372 355 south of MD 109. 373 374 Page 68 Revise recommendation for Georgia Avenue (MD 97) as follows: 375 376 Do not designate Georgia Avenue rustic near Brookeville. 377 378 Two short segments of Georgia Avenue were suggested as rustic roads, one 379 on either side of the Town of Barnesville limits and the access points for the 380 Brookeville Bypass, [currently under construction] which was opened for 381 traffic between the approval of the Planning Board Draft of the plan and 382 consideration of the plan by the County Council. The [idea is that the] Bypass 383 will carry a majority of the traffic, leaving a much lower traffic volume 384 entering and leaving historic Brookeville. This idea should be reconsidered 385 once the Bypass has been completed and new traffic patterns have been established in order to determine if the remaining parts of "Old" Georgia 386 Avenue, called "High Street" in the Town of Brookeville, meet the criteria for 387 388 a rustic designation. 389 390 Revise recommendation for Holsey Road as follows: Page 78 391 392 [Designate Holsey Road rustic.] 393 394 Do not designate Holsey Road rustic. 395 Area residents, some of whom are descended from the early inhabitants of Holsey 396 397 Road and nearby Friendship, an African American kinship community, expressed 398 a desire to improve properties along Holsey Road in the future and voiced 399 concerns that a rustic designation would preclude such improvements as widening, drainage, sidewalks, and lighting. One person expressed additional 400 401 concerns regarding safety and fire and rescue access because of the narrow road 402 and curves with limited sight distance, especially given an increase in delivery 403 trucks on the road. 404

The first part of Holsey Road has an industrial character because of the land use on the south side of the road. This is followed by several houses, some modern in appearance. The rustic character of the road begins about 1,000 feet east of Ridge Road (MD 27), leaving approximately half a mile of road eligible for a rustic classification. However, because residents in the area have indicated a desire to improve the properties along the road, including improvements to the roadway itself, a rustic designation is not appropriate for Holsey Road.

405

406

407

408

409

410

411

Page 12 Resolution No.:

412 413 Page 81 Revise the first recommendation for Johnson Road as follows: 414 415 Clarify the eastern extent of Johnson Road to begin at the entry drive to James 416 Hubert Blake High School. Reclassify the segment between the entry drive and 417 Norwood Road as a neighborhood connector. 418 419 Page 82 Revise recommendation for Link Road as follows: 420 421 Remove the road from the Rustic Roads program. Reclassify Link Road as a 422 country road. 423 424 Page 83 Revise the final sentence of the Link Road recommendation as follows: 425 426 The road should [revert to unclassified] be reclassified as a country road. 427 428 Page 83 Revise recommendation for Meeting House Road as follows: 429 430 [No new recommendations.] 431 Recommendation: 432 433 434 Update the northern extent of the exceptional rustic classification to the 435 CRN/R-200 boundary on the east side of the road (approximately 300 feet 436 south of Olney-Sandy Spring Road [MD 108]). Reclassify Meeting House 437 Road as a country road north of this boundary. 438 439 The properties on both sides of Meeting House Road are zoned CRN south of 440 MD 108—for approximately 300 feet on the east side and 600 feet on the west side. The road and property along its west side are also in the Sandy Spring 441 442 Historic District, which continues to the south on the Sandy Spring Friends 443 Meeting House property. There is a parking lot along the east side of the road 444 that serves the commercial uses in the former fire station on the southeast corner of the intersection. There is a parking lot entry drive on the west side of 445 Meeting House Road approximately 100 feet south of MD 108 that serves the 446 447 uses on the west side of the road. The building in the southwest corner of MD 448 108 and Meeting House Road and the larger building fronting Meeting House 449 Road were both included in an application in 2021 to adaptively reuse both 450 buildings as part of a 56-unit age-restricted housing community. Concrete 451 curbs line both sides of Meeting House Road past the entry on the west, while 452 on the east side the parking lot merges with the street for another 80 feet, 453 followed by a short section of fence partially concealing trash receptacles. 454 455 Although it is within the CRN zone, the design of the building and grounds on 456 the west side of the road here help reinforce the historic character of the road and contribute to the experience of Meeting House Road as an exceptional 457

Page 13 Resolution No.:

458 459 460 461 462		rustic road, but the retail-serving parking lot and land use on the east side detract from that character. The exceptional rustic road should begin past the CRN-zoned property on the east side of the road. The segment north of the CRN/R-200 boundary should be reclassified as a country road.
463 464	Page 87	Revise the second recommendation for Old Hundred Road (MD 109) as follows:
465 466 467 468		Update the northern extent of the rustic portion of the road to end at Peach Tree Road instead of Frederick Road (MD 355). Reclassify this segment of Old Hundred Road as a country connector.
469 470 471	Page 87	Revise the final sentence of the Old Hundred Road (MD 109) recommendations as follows:
471 472 473 474 475		The road segment should be reclassified [as an arterial road in the <i>Master Plan of Highways</i> and] as a country connector [road per the <i>Complete Streets Design Guidelines</i>].
476 477	Page 91	Revise recommendation for Schaeffer Road as follows:
478 479 480 481		Update the eastern extent of Schaeffer Road so that it ends at Burdette Lane. Reclassify the segment between the entry drive and Burdette Lane as a neighborhood connector.
482 483	Page 92	Revise recommendation for Stringtown Road as follows:
484 485 486 487		Update the southern extent of Stringtown Road from Snowden Farm Parkway to the Cedarbrook Community Church entry drive. <u>Reclassify the segment between the entry drive and Snowden Farm Parkway as a neighborhood connector.</u>
488 489 490	Page 98	Add an "Appendixes" heading to make "Chapter 49, Article 8. Rustic Roads Program" the first plan appendix.
491 492 493	Page 98	Update the appendix "Chapter 49, Article 8. Rustic Roads Program" to indicate the changes to the Rustic Roads Advisory Committee enacted by Bill 30-23.
494 495 496	Page 120	Revise fold-out map Rustic Roads as Recommended to reflect the final status of roads in the plan.
497 498 499	Page 121	Revise fold-out map Roadway Classifications to reflect the final status of roads in the plan.
500 501 502	Page 122	Revise fold-out Roadway Classifications Map Key to reflect the final status of roads in the plan.

Page 14 Resolution No.:

503 504 505 506	Pages 120-12	22 Rearrange the fold-out maps and map key so that the Roadway Classifications map and key are on facing pages, with the Rustic Roads as Recommended map following.
507 508 509		erences in this section are to Volume II: Road Profiles of the February 2023 Planning of the Rustic Roads Functional Master Plan Update.
510 511	Page 2	Revise the second sentence in the "Road Characteristics" section as follows:
511 512 513 514 515		The width shown in the table is <u>approximate and is</u> frequently expressed as a range because road widths vary throughout their length <u>and roadway edges are sometimes buried beneath foliage or have deteriorated</u> .
516 517 518	Page 33	Add the following sentence to the end of the introductory text of the road profile for Bentley Road:
519 520 521		This plan removes the rustic designation between Olney-Sandy Spring Road (MD 108) and the Sandy Spring Museum entry drive.
522 523 524	Page 33	Revise the second paragraph of the Travelling Experience for Bentley Road as follows:
525 526 527 528		A gas station sits close to the road on the west side and the Sandy Spring Museum is located behind groups of trees to the east; the rustic section of the road begins at the museum's entry drive.
529 530	Page 34	Revise the Road Characteristics table for Bentley Road as follows:
	Extents	[Entire road: Olney-Sandy Spring Rd (MD 108)] <u>Sandy Spring Museum entry</u> drive (approximately 265 feet north of Olney-Sandy Spring Road [MD 108]) to end of the road
	Length	[0.49] 0.44 miles
	Width	10-18 feet
	Surface	Paved
	Lanes	No centerline or edge markings
	Shoulders	None
531 532 533	Page 35	Revise the map of Bentley Road to reflect the new southern extent.
534 535 536 537 538	Page 104	At the top of the road profile for Elton Farm Road, indicate that the road is a rustic road rather than an exceptional rustic road. Remove the "changed classification" symbol and add a "revised significant features" symbol. Remove the following line from the introductory text:
539 540		[This plan reclassifies this road exceptional rustic.]

Page 15 Resolution No.:

541	Page 104	Revise the first significant feature of Elton Farm Road as follows:
542543544		[Unpaved road] Narrow road with trees close to road
545 546	Page 106	Revise the map of Elton Farm Road to show the road as rustic.
547 548	Page 111-113	Remove the road profile for Frederick Road.
549 550	Page 154-157	Remove the road profile for Holsey Road.
551 552 553	Page 158	Revise the fourth sentence of the Travelling Experience in the Howard Road profile as follows:
554 555 556 557		South of its intersection with Elton Farm Road ([an exceptional] <u>a</u> rustic road), the Royer-Brooks Farm (Master Plan Historic Site #23/12) is located on the west side of the road.
558 559 560	Page 206	Add the following sentence to the end of the introductory text of the road profile for Meeting House Road:
561 562 563		This plan removes the exceptional rustic designation between Olney-Sandy Spring Road (MD 108) and the CRN/R-200 boundary on the east side of the road.
564 565 566	Page 206	Revise the second sentence of the Travelling Experience for Meeting House Road as follows:
567 568 569 570 571 572		The exceptional rustic designation begins after the parking lot behind the former fire station on the left. [Passing those and] Past the Montgomery Mutual Building, the pavement narrows and the road enters the Sandy Spring Meeting property; the 1859 "Lyceum" and newer Community House and cemetery are on the east, with a former county-champion tulip poplar in the cemetery visible from the road.
573 574	Page 207	Revise the Road Characteristics table for Meeting House Road as follows:
		[Olney-Sandy Spring Road (MD 108)] <u>CRN/R-200 boundary on the east side of the road (approximately 300 feet south of Olney-Sandy Spring Road [MD 108])</u> to end of county maintenance
	Length	[0.41] <u>0.35</u> miles
	Width	12-20 feet
	Surface	Paved
	Lanes	No center line or edge markings
	Shoulders	None

Page 208 Revise the map of Meeting House Road to reflect the new northern extent.

575

576577

Page 16 Resolution No.:

578 Page 239 Revise the last sentence of the History section in the Mullinix Mill Road profile as 579 follows: 580 Local tradition holds that families formerly enslaved by Asbury Mullinix were the 581 first settlers along Holsey Road [(a rustic road)] in the early- to mid-19th century. 582 583 584 General 585 586 All illustrations and tables included in the Plan will be revised to reflect the District Council 587 changes to the Planning Board Draft of the Rustic Roads Functional Master Plan Update 588 (February 2023). The text and graphics will be revised as necessary to achieve and improve 589 clarity and consistency, to update factual information, and to convey the actions of the District 590 Council. Graphics and tables will be revised and re-numbered, where necessary, to be consistent 591 with the text and titles. 592 This is a correct copy of Council action. 593 594 595

Sara R. Tenenbaum, Clerk of the Council

596

(68)